## ROCKS AND MINERALS

Britannica Illustrated Science Library



#### About the pagination of this eBook

Due to the unique page numbering scheme of this book, the electronic pagination of the eBook does not match the pagination of the printed version. To navigate the text, please use the electronic Table of Contents that appears alongside the eBook or the Search function.

For citation purposes, use the page numbers that appear in the text.

# ROCKS AND MINERALS

# Britannica Illustrated Science Library

Encyclopædia Britannica, Inc. Chicago = London = New Delhi = Paris = Seoul = Sydney = Taipei = Tokyo

### Britannica Illustrated Science Library

© 2008 Editorial Sol 90

All rights reserved.

Idea and Concept of This Work: Editorial Sol 90

Project Management: Fabián Cassan

**Photo Credits:** Corbis, ESA, Getty Images, Graphic News, NASA, National Geographic, Science Photo Library

**Illustrators:** Guido Arroyo, Pablo Aschei, Gustavo J. Caironi, Hernán Cañellas, Leonardo César, José Luis Corsetti, Vanina Farías, Joana Garrido, Celina Hilbert, Isidro López, Diego Martín, Jorge Martínez, Marco Menco, Ala de Mosca, Diego Mourelos, Eduardo Pérez, Javier Pérez, Ariel Piroyansky, Ariel Roldán, Marcel Socías, Néstor Taylor, Trebol Animation, Juan Venegas, Coralia Vignau, 3DN, 3DOM studio, Jorge Ivanovich, Fernando Ramallo, Constanza Vicco, Diego Mourelos

Composition and Pre-press Services: Editorial Sol 90

Translation Services and Index: Publication Services, Inc.

#### Portions © 2008 Encyclopædia Britannica, Inc.

Encyclopædia Britannica, Britannica, and the thistle logo are registered trademarks of Encyclopædia Britannica, Inc.

#### **Britannica Illustrated Science Library Staff**

#### **Editorial**

Michael Levy, *Executive Editor, Core Editorial* John Rafferty, *Associate Editor, Earth Sciences* William L. Hosch, *Associate Editor, Mathematics and Computers* Kara Rogers, *Associate Editor, Life Sciences* Rob Curley, *Senior Editor, Science and Technology* David Hayes, *Special Projects Editor* 

#### **Art and Composition**

Steven N. Kapusta, *Director* Carol A. Gaines, *Composition Supervisor* Christine McCabe, *Senior Illustrator* 

Media Acquisition Kathy Nakamura, *Manager* 

**Copy Department** Sylvia Wallace, *Director* Julian Ronning, *Supervisor* 

**Information Management and Retrieval** Sheila Vasich, *Information Architect* 

**Production Control** Marilyn L. Barton

Manufacturing Kim Gerber, *Director* 

#### Encyclopædia Britannica, Inc.

Jacob E. Safra, Chairman of the Board

Jorge Aguilar-Cauz, President

Michael Ross, Senior Vice President, Corporate Development

Dale H. Hoiberg, Senior Vice President and Editor

Marsha Mackenzie, Director of Production

International Standard Book Number (set): 978-1-59339-797-5 International Standard Book Number (volume): 978-1-59339-799-9 Britannica Illustrated Science Library: Rocks and Minerals 2008

Printed in China



www.britannica.com

# Rocks and Minerals



# Contents

**PHOTOGRAPH ON PAGE 1** A stone with a blue opal in its center is a product of time, since it forms over millions of years.

### Dynamics of the Earth's Crust

Page 6

## Minerals

Page 18

### Formation and Transformation of Rocks


Page 40

## Classes of Rocks

Page 60

## Use of Rocks and Minerals

Page 76



# Memory of the Planet

ocks, like airplane flight recorders, store in their interior very useful information about what has happened in the past. Whether forming caves in the middle of mountains, mixed among folds, or lying at the bottom of lakes and oceans, stones are everywhere, and they hold clues to the past. By studying rocks, we can reconstruct the history of the Earth. Even the most insignificant rocks can tell stories about other times, because rocks have been around since the beginning of the universe. They were part of the cloud of dust and gases that revolved around the Sun over four billion years ago. Rocks have been

silent witnesses to the cataclysms our planet has experienced. They know the cold of the glacial era, the intense heat of the Earth's interior, and the fury of the oceans. They store much information about how external agents, such as wind, rain, ice, and temperature changes, have been altering the planet's surface for millions of years.

or ancient civilizations, stones symbolized eternity. This idea has persisted throughout time because stones endure, but they are recycled time and again. Fifty million years from now, nothing will be as we now know it—not the Andes, nor the Himalayas, nor the ice of Antarctica, nor the Sahara Desert. Weathering and erosion, though slow, will never stop. This should free us from any illusion of the immortality of the Earth's features. What will everything be like in the future? We don't know. The only sure

THE MONK'S HOUS his orthodox monk anic cave, very close to 11 Christian churches located i the Ethiopian town of Lalik


thing is that there will be rocks. Only stones will remain, and their chemical composition, shape, and texture will provide clues about previous geological events and about what the Earth's surface was like in the past. In the pages of this book, illustrated with stunning images, you will find invaluable information about the language of rocks and natural forces in general. You will also learn to identify the most important minerals, know their physical and chemical properties, and discover the environments in which they form.

id you know that the Earth's crust and its oceans are sources of useful and essential minerals for human beings? Coal, petroleum, and natural gas found in the crust allow us to travel and to heat our homes. Furthermore, practically all the products that surround us have elements provided by rocks and minerals. For example, aluminum is used to produce beverage cans; copper is used in electric cables: and titanium, mixed with other durable metals, is used in the construction of spacecraft. We invite you to enjoy this book. It is full of interesting and worthwhile information. Don't miss out on it!

# Dynamics of the Earth's Crust

#### MOUNTAINS OF SAND

orkscrew Canyon in Arizona ontains an array of shapes, colors, nd textures. The sand varies from ink to yellow to red depending on he sunlight it receives.



he Earth is like a blender in which rocks are moved around, broken, and crumbled. The fragments are deposited, forming different layers. Then weathering and erosion by wind and rain wear down and transform the rock. This produces mountains, cliffs, and sand dunes, among other features. The deposited material settles into layers of sediment that eventually become sedimentary rock. This rock cycle never stops. In 50 million years, no single mountain we know will exist in the same condition as it does today. TRAVERSING TIME 8-11 UNDER CONSTRUCTION 12-13 A CHANGING SURFACE 14-15 BEFORE ROCK, MINERAL 16-17

# **Traversing** Time

eologists and paleontologists use many sources to reconstruct the Earth's history. The analysis of rocks, minerals, and fossils found on the Earth's surface provides data about the deepest layers of the planet's crust and reveals both climatic and atmospheric changes that are often associated with catastrophes. Craters caused by the impact of meteorites and other bodies on the surface of the Earth also reveal valuable information about the history of the planet.

#### Complex Structure

THE FORMATION OF THE INTERIOR Cosmic materials began to accumulate, forming a growing celestial body, the precursor of the Earth. High temperatures combined with gravity caused the heaviest elements to migrate to the center of the planet and the lighter ones to move toward the surface. Under a rain of meteors, the external lavers began to consolidate and form the Earth's crust. In the center, metals such as iron concentrated into a red-hot nucleus

4.600 Age in millions of years

Hadean

Pregeologic

ERA

PERIOD

**EPOCH** 

Small bodies and dust accumulate to become the size of an asteroid.



The oldest rocks metamorphose. forming gneiss.

## 2.500

Proterozoic Precambrian



1.100

forms.

Canada.

Rodinia, an early

supercontinent.

A meteorite falls in

Sudbury, Ontario,

THE CORE The Earth's core is extremely hot and is made mostly of iron and nickel.

## Mountains

Geological history recognizes long periods (lasting

called orogenies. Each orogeny is characterized by

millions of years) of intense mountain formation

METALLIC CORE

The light elements form the mantle

are external folds of the crust produced by extremely powerful forces occurring inside the Earth.

### 542

The supercontinent Panotia forms, containing portions of present-day continents. North America separates from Panotia.



its own particular materials and location. The first major orogeny (Caledonian folding) begins. Gondwana moves

**OROGENIES** 

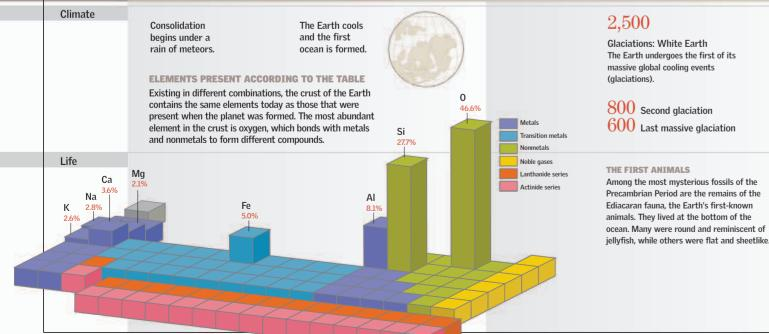
toward the South

Pole

Laurentia and Baltica converge creating the Caledonian range Gneiss forms on the coast of Scotland

Silurian

By this period, vertebrates with mandibles, such as the placoderms,




#### 488.3 542 443.7 **Paleozoic** THE ERA OF PRIMITIVE LIFE **Ordovician** Cambrian Temperatures fall. It is thought that the The level of carbon Earth's atmosphere dioxide (CO<sub>2</sub>) in the contained far less carbon dioxide during the atmosphere is 16 times higher than it Ordovician than today. is today. Temperatures fluctuate within a range similar to what we experience today. THE CAMBRIAN EXPLOSION Fossils from this time attest to the great diversity of marine animals and the emergence of different types of skeletal structures, such

TRILOBITES Marine arthropods with mineralized exoskeletons

as those found in sponges

and trilobites

osteichthyans (bony fish), and acanthodians, have already emerged



The region that will become North America moves toward the Equator, thus initiating the development of the most important carboniferous formations. Gondwana moves slowly: the ocean floor spreads at a similar speed.

The fragments of continents combine to form a single continent called Pangea.

The Appalachian Mountains form. The formation of slate through sedimentation is at its peak.

Baltica and Siberia clash, forming the Ural

Devonian

Carboniferous

Temperatures were typically warmer than today, and oxygen (0<sub>2</sub>) levels attained their maximun

Hot, humid climates produce exuberant forests in swamplands

#### Permian

The largest carbon deposits we observe today form where forests previously existed.

SILURIAN One of the first pisciform vertebrates, an armored fish without mandible

The rocks of this period contain an abundance of fish fossils.

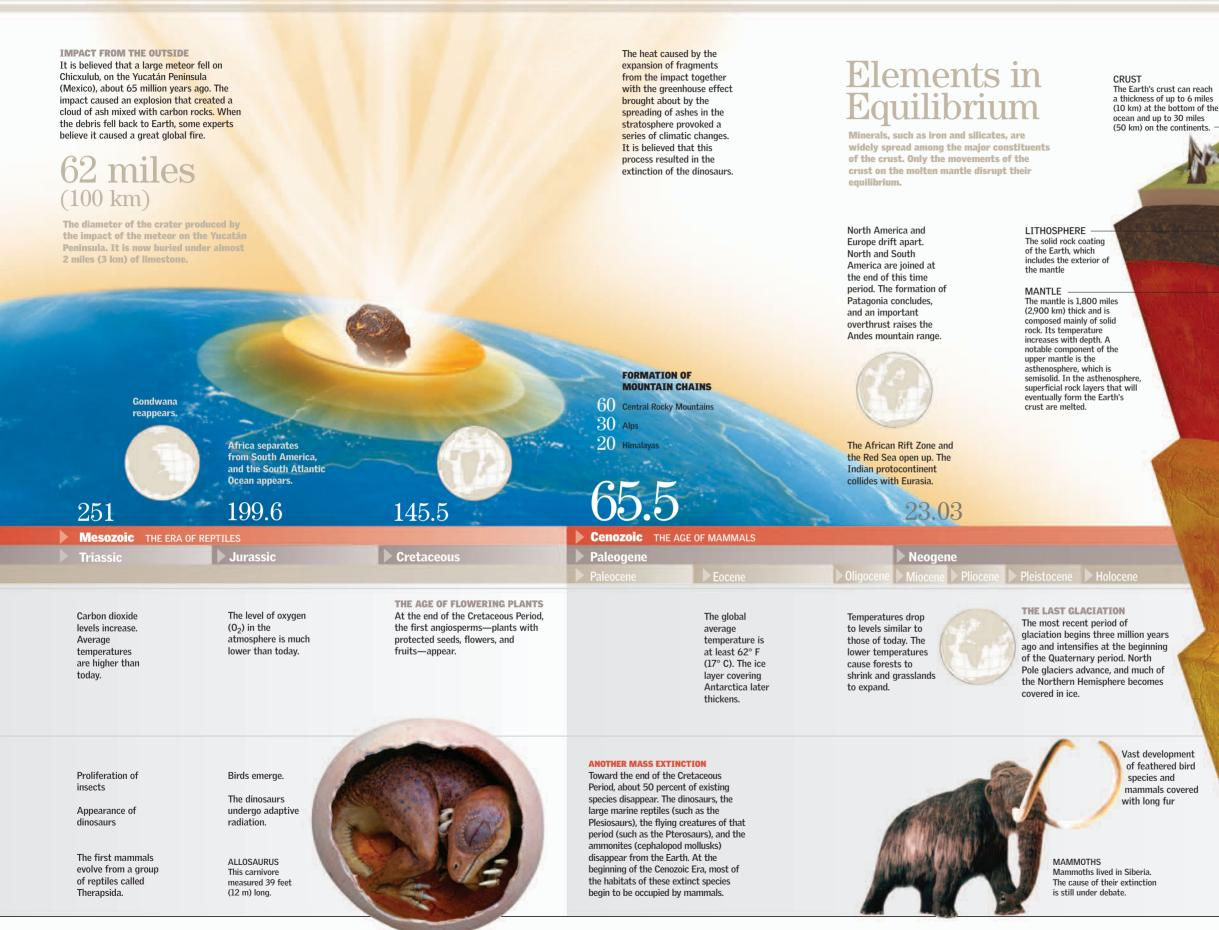
Areas of solid ground are populated by gigantic ferns.

Amphibians diversify and reptiles originate from one amphibian group to become the first amniotes. Winged insects such as dragonflies emerge

Palm trees and conifers replace the vegetation from the **Carboniferous** Period

#### MASS EXTINCTION

Near the end of the Permian Period, an estimated 95 percent of marine organisms and over two thirds of terrestrial ones perish in the greatest known mass extinction.



#### CORE

Outer Core The outer core is 1,400 miles (2,270 km) thick and contains melted iron nickel, and other minor chemical compounds.

#### Inner Core

The inner core has a diameter of 756 miles (1.216 km). It is made of iron and nickel, which are solidified due to their exposure to high pressure and temperature conditions.

#### HUMAN BEINGS APPEAR ON EARTH.

Although the oldest hominid fossils (Sahelanthropus) date back to seven million years ago, it is believed that modern humans emerged in Africa at the end of the Pleistocene. Humans migrated to Europe 100,000 years ago, although settling there was difficult because of the glacial climate. According to one hypothesis, our ancestors reached the American continent about 10,000 years ago by traveling across the area now known as the Bering Strait.

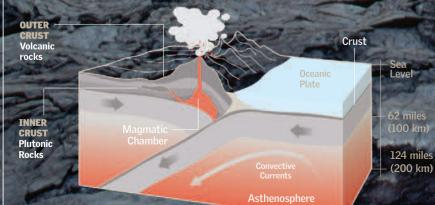


# **Under Construction**

ur planet is not a dead body, complete and unchanging. It is an ever-changing system whose activity we experience all the time: volcanoes erupt, earthquakes occur, and new rocks emerge on the Earth's surface. All these phenomena, which originate in the interior of the planet, are studied in a branch of geology called internal geodynamics. This science analyzes processes, such as continental drift and isostatic movement, which originate with the movement of the crust and result in the raising and sinking of large areas. The movement of the Earth's crust also generates the conditions that form new rocks. This movement affects magmatism (the melting of materials that solidify to become igneous rocks) and metamorphism (the series of transformations occurring in solid materials that give rise to metamorphic rocks).

### Magmatism

Magma is produced when the temperature in the mantle or crust reaches a level at which minerals with the lowest fusion point begin to melt. Because magma is less dense than the solid material surrounding it, it rises, and in so doing it cools and begins to crystallize. When this process occurs in the interior of the crust, plutonic or intrusive rocks, such as granite, are produced. If this process takes place on the outside, volcanic or effusive rocks, such as basalt, are formed.



### Metamorphism

An increase in pressure and/or temperature causes rocks to become plastic and their minerals to become unstable. These rocks then chemically react with the substances surrounding them, creating different chemical combinations and thus causing new rocks to form. These rocks are called metamorphic rocks. Examples of this type of rock are marble, quartzite, and gneiss.

PRESSURE This force gives rise to new metamorphic rocks, as older rocks fuse with the minerals that surround them TEMPERATURE High temperatures make the rocks plastic and their minerals unstable.

-

#### Folding

Although solid, the materials forming the Earth's crust are elastic. The powerful forces of the Earth place stress upon the materials and create folds in the rock. When this happens, the ground rises and sinks. When this activity occurs on a large scale, it can create mountain ranges or chains. This activity typically occurs in the subduction zones.

-

FOLDS For folds to form, rocks must be relatively plastic and be acted upon by a force.



KILAUEA CRATER Hawaii

Latitude 19° N Longitude 155° W

#### Fracture

When the forces acting upon rocks become too intense, the rocks lose their plasticity and break, creating two types of fractures: joints and faults. When this process happens too abruptly, earthquakes occur. Joints are fissures and cracks, whereas faults are fractures in which blocks are displaced parallel to a fracture plane.

> When rocks rupture quickly, ar earthquake occurs

# A Changing Surface

he molding of the Earth's crust is the product of two great destructive forces: weathering and erosion. Through the combination of these processes, rocks merge, disintegrate, and join again. Living organisms, especially plant roots and digging animals, cooperate with these geologic processes. Once the structure of the minerals that make up a rock is disrupted, the minerals disintegrate and fall to the mercy of the rain and wind, which erode them.

#### Erosion

External agents, such as water, wind, air, and living beings, either acting separately or together, wear down, and their loose fragments may be transported. This process is known as erosion. In dry regions, the wind transports grains of sand that strike and polish exposed rocks. On the coast, wave action slowly eats away at the rocks.

#### EOLIAN PROCESS<u>ES</u>

The wind drags small particles against the rocks. This wears them down and produces new deposits of either loess or sand depending on the size of the particle.

#### HYDROLOGIC PROCESSES

All types of moving water slowly wear down rock surfaces and carry loose particles away. The size of the particles that are carried away from the rock surface depends on the volume and speed of the flowing water. High-volume and highvelocity water can move larger particles.

### Weathering

Mechanical agents can disintegrate rocks, and chemical agents can decompose them. Disintegration and decomposition can result from the actions of plant roots, heat, cold, wind, and acid rain. The breaking down of rock is a slow but inexorable process.

#### MECHANICAL PROCESSES

A variety of forces can cause rock fragments to break into smaller pieces, either by acting on the rocks directly or by transporting rock fragments that chip away at the rock surface

3

WATER In a liquid or frozen state, water penetrates into the rock fissures, causing them to expand and shatter.

\*\*\*

#### CHEMICAL PROCESSES

The mineral components of rocks are altered. They either become new minerals or are released in solution. **ROCKS AND MINERALS 15** 

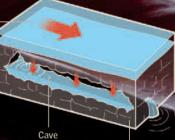


#### CORKSCREW CANYON Arizona

Latitude 36° 30′ N Longitude 111° 24′ W



Water



Limestone

and the second

TEMPERATURE

When the temperature of the air changes significantly over a few hours, it causes rocks to expand and contract abruptly. The daily repetition of this phenomenon can cause rocks to rupture.

## Transportation and Sedimentation

In this process, materials eroded by the wind or water are carried away and deposited at lower elevations, and these new deposits can later turn into other rocks.

# Before Rock, Mineral

he planet on which we live can be seen as a large rock or, more precisely, as a large sphere composed of many types of rocks. These rocks are composed of tiny fragments of one or more materials. These materials are minerals, which result from the interaction of different chemical elements, each of which is stable only under specific conditions of pressure and temperature. Both rocks and minerals are studied in the branches of geology called petrology and mineralogy.

### **9** million $\Box$ years ago

rock batholiths formed during a period of great volcanic activity and created the Torres del Paine and its high mountains.

### From Minerals to Rocks

From a chemical perspective, a mineral is a homogeneous substance. A rock, on the other homogeneous substance. A rock, of the other hand, is composed of different chemical substances, which, in turn, are components of minerals. The mineral components of rocks are also those of mountains. Thus, according to this perspective, it is possible to distinguish between rocks and minerals.



**TORRES DEL PAINE Chilean Patagonia** 

Latitude 52° 20′ S Longitude 71° 55' W

Composition Granite Highest summit Paine Grande (10,000 feet [3,050 m]) Surface 598 acres (242 ha)

Torres del Paine National Park is located in Chile between the massif of the Andes and the Patagonian steppes.

HANGE OF STATE

**ROCKS AND MINERALS 17** 

#### QUARTZ Composed of silica, quartz gives rock a white color

aluminum, potassium and other minerals, mica can be black or colorless.

FELDSPAR A light-colored silicate, feldspar makes up a large part of the crust.

ock composed of eldspar, guartz, and

erature and pressure play a prominent part in roc transformation. Inside the Earth, liquid magma is produced. When it reaches the surface, it solidifies. A similar process happens to water when it freezes upon reaching 32° F (0° C).

# Minerals

#### DALLOL VOLCANO

Located in Ethiopia, Dallol is the only nonoceanic volcano on Earth below sea level, making it one of the hottest places on the planet. Sulfur and other minerals that spring from this volcano create very vivid colors. YOU ARE WHAT YOU HAVE 20-21 A QUESTION OF STYLE 22-23 HOW TO RECOGNIZE MINERALS 24-25 A DESERT OF MINERALS 26-27 THE ESSENCE OF CRYSTALS 28-29

allol is basically a desert of minerals whose ivorycolored crust is scattered with green ponds and towers of sulfur salts in

shades of orange. Some minerals belong to a very special class. Known as gems, they are sought and hoarded for their great beauty. The most valuable gems are diamonds. Did you know it took human beings thousands of years to separate metal from rock? Did you also know that certain nonmetallic minerals are valued for their usefulness? CRYSTALLINE SYMMETRY 30-31 PRECIOUS CRYSTALS 32-33 DIAMONDS IN HISTORY 34-35 THE MOST COMMON MINERALS 36-37 THE NONSILICATES 38-39

Graphite, for instance, is used to make pencils; gypsum is used in construction; and halite, also known as salt, is used in cooking.

# You Are What You Have

inerals are the "bricks" of materials that make up the Earth and all other solid bodies in the universe. They are usually defined both by their chemical composition and by their orderly internal structure. Most are solid crystalline substances. However, some minerals have a disordered internal structure and are simply amorphous solids similar to glass. Studying minerals helps us to understand the origin of the Earth. Minerals are classified according to their composition and internal structure, as well as by the properties of hardness, weight, color, luster, and transparency. Although more than 4.000 minerals have been discovered, only about 30 are common on the Earth's surface.

### Components

The basic components of minerals are the chemical elements listed on the periodic table. Minerals are classified as native if they are found in isolation, contain only one element, and occur in their purest state. On the other hand, they are classified as compound if they are composed of two or more elements. Most minerals fall into the compound category.

#### **1** NATIVE MINERALS

These minerals are classified into: A- METALS AND INTERMETALS Native minerals have high thermal and electrical conductivity, a typically metallic luster, low hardness, ductility, and malleability. They are easy to identify and include gold, copper, and lead.

GOLD An excellent thermal and electrical conductor. Acids have little or no effect on it.



**B- SEMIMETALS** Native minerals that are more fragile than metals and have a lower conductivity Examples are arsenio ntimony, and bismuth



STLVER The close-up image shows the dendrites formed by the stacking of octahedrons, sometimes in an elongated form. Microphotograph of

silver crystal dendrites

**C- NONMETALS** An important group of minerals, which includes sulfu



#### COMPOUND 2 MINERALS

**Compound minerals** are created when chemical bonds form between atoms of more than one element. The properties of a compound mineral differ from those of its constituent elements

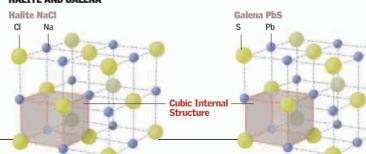
HALITE is composed of chlorine and sodium

#### Isomorphism happens when minerals with the same structure, such as halite and galena. exchange cations. The structure remains the same, but the resulting substance is different, because one ion has been exchanged for another. An example of this process is siderite (rhombic

FeCO<sub>3</sub>), which gradually changes to magnesite (MgCO<sub>3</sub>) when it trades its iron (Fe) for similarlysized magnesium (Mg). Because the ions are the same size, the structure remains unchanged.

#### HALITE AND GALENA

**Isotypic Minerals** 



have been recognized by the International Association of Mineralogy

### **Polymorphism**

A phenomenon in which the same chemical composition can create multiple structures and, consequently, result in the creation of several different minerals. The transition of one polymorphous variant into another, facilitated by temperature or pressure conditions, can be fast or slow and either reversible or irreversible.

Chemical Composition	Crystallization System	Mineral
CaCO <sub>3</sub>	Trigonal	Calcite
CaCO <sub>3</sub>	Rhombic	Aragonite
FeS <sub>2</sub>	Cubic	Pyrite
FeS <sub>2</sub>	Rhombic	Marcasite
С	Cubic	Diamond
С	Hexagonal	Graphite

#### DIAMOND AND GRAPHITE

A mineral's internal structure influences its hardness. Both graphite and diamond are composed only of carbon; however, they have different degrees of hardness.

#### types of minerals



Model demonstrat how one atom bond to the other four

Each atom is joined to four other atoms of the same type. The carbon network extends in three dimensions by means of strong covalent bonds. This provides the mineral with an almost unbreakable hardness.

Hardness of 10 on the Mohs scale

Atoms form hexagons that are strongly interconnected in parallel sheets. This structure allows the sheets to slide over one another

Hardness of 1 on the Mohs scale

# A Question of Style

properties is to use an X-ray diffractometer.

#### Color

is one of the most striking properties of minerals. However, in determining the identity of a mineral, color is not always useful. Some minerals never change color; they are called idiochromatic. Others whose colors are variable are called allochromatic. A mineral's color changes can be related, among other things, to the presence of impurities or inclusions (solid bodies) inside of it.

INHERENT COLOR example is malachite.



### Luminescence

Certain minerals emit light when they are exposed to particular sources of energy. A mineral is fluorescent if it lights up when exposed to ultraviolet rays or X-rays. It is phosphorescent if it keeps glowing after the energy source is removed. Some minerals will also respond to cathode rays, ordinary light, heat, or other electric currents.

Refraction and Luster

Refraction is related to the speed with which light moves through a crystal. Depending on how light propagates through them, minerals can be classified as monorefringent or birefringent. Luster results from reflection and refraction of light on the surface of a mineral. In general, it depends on the index of refraction of a mineral's surface, the absorption of incident light, and other factors, such as concrete characteristics of the observed surface (for instance, degree of smoothness and polish). Based on their luster, minerals can be divided into three categories.

#### SUBMETALLIC Vinerals in this class have a luster that is neither netallic nor nonmetalli

NONMETALLIC · Minerals in this class

transmit light when cut into very thin sheets. The can have several types o luster: vitreous (quartz) pearlescent, silky (talc) resinous. or earth



#### EXOTIC COLOR A mineral can have several


shades, depending on its impurities or inclusions.

#### QUARTZ



**ROCK CRYSTAL** Colorless; the purest state of quartz

Other secondary minerals known as exotic minerals, are responsible for giving quartz its color; when it lacks exotic minerals, quartz is colorless.

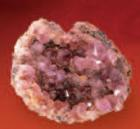


ROSE The presence of manganese results in a pink color

> CITRINE The presence of iron produces a very pale yellow color



SMOKY Dark, brown, or gray minerals



AMETHYST The presence of iron in a ferric state results in a purple color.

**ROCKS AND MINERALS 23** 

tz of nonuniform colorin

Agates crystallize in banded patterns because of the environments in which they form. They fill the cavities of rocks by precipitating out of aqueous solutions at low temperatures. Their colors reflect the porosity of the stone, its degree of inclusions, and the crystallization process.

#### METALLIC

Minerals in this class are completely opaque, a characteristic typical of nativ elements, such as copper, an sulfides, such as galen

## Streak

is the color of a mineral's fine powder, which can be used to identify it.

# How to Recognize Minerals

URMALINE s a mineral of the

Some tourmaline crystals can have two or more colors

silicate group

COLOR

mineral's physical properties are very important for recognizing it at first glance. One physical property is hardness. One mineral is harder than another when the former can scratch the latter. A mineral's degree of hardness is based on a scale, ranging from 1 to 10, that was created by German mineralogist Friedrich Mohs. Another physical property of a mineral is its tenacity, or cohesion—that is, its degree of resistance to rupture, deformation, or crushing. Yet another is magnetism, the ability of a mineral to be attracted by a magnet.

### **Exfoliation and Fracture**

When a mineral tends to break along the planes of weak bonds in its crystalline structure, it separates into flat sheets parallel to its surface. This is called exfoliation. Minerals that do not exfoliate when they break are said to exhibit fracture, which typically occurs in irregular patterns.

#### **TYPES OF EXFOLIATION**



Rhombohedral

Octahedral



Pinacoida Prismatic and

Pinacoidal (Basal)

An uneven, splintery mineral surface

FRACTURE can be irregular, conchoidal, smooth,

splintery, or earthy.

MOHS SCALE from the softest to the har atched by <u>the one that rank</u> est. Each

TALC

is the softest



GYPSUM can be scratched by a fingernail.

CALCITE 6 is as hard as a **J**. bronze coin.

FLUORITE can be scratched by a knife. 

APATITE can be scratched by a piece of glass. 6. ORTHOCLASE can be scratch by a drill bit. ORTHOCLASE can be scratched

QUARTZ •



#### **ROCKS AND MINERALS 25**

### Electricity Generation

Piezoelectricity and pyroelectricity are phenomena exhibited by certain crystals, such as guartz, which acquire a polarized charge because exposure to temperature change or mechanical tension creates a difference in electrical potential at their ends.



The generation of electric currents that can occur when mechanical tension redistributes the negative and positive charges in a crystal. ourmaline is an example

Positive charge

Venativ charge

#### PYROELECTRICITY

The generation of electric currents that can occur when a crystal is subjected to changes in temperature and, consequently

Positive

#### DENSITY

reflects the structure and chemical composition of a mineral. Gold and platinum are among the most dense minerals

7 to 7.5

IS THE HARDNESS OF THE TOURMALINE ON THE MOHS SCALE.

TOPAZ can be scratched • with a steel file.



can be s only by can be scratched

is the hardest mineral.

# A Desert of Minerals

he Dallol region is part of the Afar depression in Ethiopia. It is known as "the devil's kitchen" because it has the highest average temperature in the world, 93° F (34° C). Dallol is basically a desert of minerals with an ivory-colored crust, sprinkled with green ponds and towers of sulfurous salt, in shades of orange, called hornitos (8 to 10 feet [2.5-3 m] high), many of which are active and spit out boiling water.

INACTIVE HORNITO

### **Salt Deposits**

Hydrothermal activity occurs when underground water comes in contact with volcanic heat. The heat causes the water to rise at high pressure through layers of salt and sulfur. The water then dissolves the salt and sulfur, which precipitate out as the water cools at the surface. As a result, ponds and hornitos are created. The richness of their coloring may be explained by their sulfurous composition and by the presence of certain bacteria.



### DALLOL VOLCANO Location Type of volcan Elevation

Afar Depression **Explosion Crater** -125 feet (-48 m) Last eruption 1926 135,000 tons Annual salt extraction

**ETHIOPIA** 

Longitude 39° E

Latitude 9° N

## 3.3 billion tons (3 billion metric tons)

TOTAL RESERVE OF ROCK SALT IN THE AFAR DEPRESSION

#### MINERALIZATION PROCESS

Water expelled from its magmati spring erupts, surfacing as thermal water. When the water evaporates salt deposits are formed.

3 HEAT The heat causes the water to evaporate. Salt deposits form on the surface.

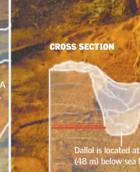
2 ASCENT Water rises to the surface through layers of salt and sulfur deposits.

> HEAT Volcanic heat warms the water underground.





YEMEN



at 125 feet

## Manual Extraction

Salt is extracted without ma inhabitants of the Borena re in southern Eth the mineral by hand for a living. They wear turbans to p themselves from the harmful effects of the Sun. Camels e day's load to the nearest villag

## 148,800 tons (135,000 metric tons)

per year Amount of salt obtained manually in the Afar (or Danakil) depression

2.00

### Borena

percent of the Eth


#### **TYPES OF HORNITOS**

There are two types of hornitos active ones, which forcefully expel boiling water, and inactive ones, which simply contain salt.

ACTIVE It expels boiling water, and it is constantly growing

INACTIVE Composed of salt, the I no longer expels water. It was active in the past

When its exterior is dark, a hornito is several months old



The hot water i

HEAT Contact with hot rock maintains the water's tomporaturo

8 to 10 feet (2.5-3 m) high

ASCENT The hot water starts to rise underground.

YOUNG, ACTIVE Hornito

the stand with the set of the


**OTHER MINERALS** In addition to sulfurs and sulfates, potassium chloride, an excellent soil fertilizer, is also extracted from the Dallol.

# The Essence of Crystals

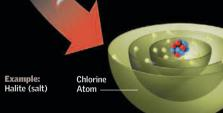
Il minerals take on a crystalline structure as they form. Most crystals originate when molten rock from inside the Earth cools and hardens. Crystallography is the branch of science that studies the growth, shape, and geometric characteristics of crystals. The arrangement of atoms in a crystal can be determined using X-ray diffraction. The relationship between chemical composition of the crystal, arrangement of atoms, and bond strengths among atoms is studied in crystallographic chemistry.

#### IONIC BOND

Typical of metallic elements that tend to lose electrons in the presence of other atoms with a negative charge. When a chlorine atom captures an electron from a sodium atom (metallic), both become electrically charged and mutually attract each other. The sodium atom shares an electron (negative charge) and becomes positively charged, whereas the chlorine completes its outer shell, becoming negative.

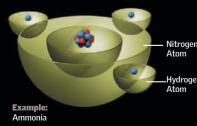


The sodium atom loses an electron and becomes positively charged.




#### **COVALENT BOND**

This type of bond occurs between two nonmetallic elements, such as nitrogen and oxygen. The atoms are geometrically organized to share electrons from their outer shells. This way, the whole structure becomes more stable.



The nitrogen atom needs three electrons to stabilize its outer shell; the hydrogen atom needs only one. The union of all four atoms creates a stable state.así la logran.

The chlorine atom gains an electron (negative charge) and becomes a negatively charged ion (anion).



The anion and the cation (positive ion) are electrically attracted to one another. They bond, forming a new stable cor

> **CRYSTALS OF COMMON SALT** When salt forms larger crystals, their shape can be seen under a microscone

CUBIC STRUCTURE is created through the spatial equilibrium between different ions, which attract each other, and similar ions, which repel each other

#### **INTERNAL CRYSTALLINE NETWORK**

A crystal's structure is repeated on the inside, even in the arrangement of its smallest parts: chlorine and sodium ions. In this case, the electrical forces (attraction among opposite ions and repulsion among similar ones) form cubes, which creates stability. However, different mineral compositions can take many other possible forms.

#### LEGEND



**Chlorine Anion** This nonmetal can only acquire a maximum negative charge of 1.



#### Sodium Cation

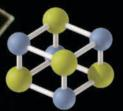
This metal can only acquire a maximum positive charge of 1.

## 7 Crystalline Systems

The combination of two ions results in a cubic form. When there are more than two ions, other structures are formed.

#### BASIC FORMS OF ATOMIC BONDING

This graphic represents an atom's internal crystalline network.



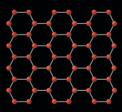
CUBE Salt (Halite) 1 chlorine atom +



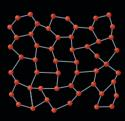
TETRAHEDRON Silica 1 silicon atom + 4 oxygen atoms

#### DIFFERENCES BETWEEN CRYSTAL AND GLASS

Glass is an amorphous solid. Because it solidifies quickly, the particles lose mobility before organizing themselves.



ATOMIC MODEL OF A CRYSTAL The particles combine slowly in regular, stable shapes.



ATOMIC MODEL OF GLASS Solidification prevents the particles from organizing themselves. This makes the structure irregular.

**Typical Characteristics** 

whose chemical elements exhibit an

A crystal is a homogeneous solid

organized internal structure. A unit cell

refers to the distribution of atoms or

molecules whose repetition in three

dimensions makes up the

crystalline structure. The

LEGEND

CRYSTALLINE SYSTEM

BRAVAIS

LATTICES

**Bravais Lattices** 

that atoms can be organized into

networks. These network types

are therefore named after him.

only 14 types of three-dimensional

In 1850, Auguste Bravais

demonstrated theoretically

existence of elements with

shared symmetry allows the 32

crystal classes to be categorized into seven groups. These groups

are based on pure geometric shapes,

such as cubes, prisms, and pyramids.

THE MOST COMMON Shapes

Cube

Octahedron

Rhomho

dodecah

Tetrahedron

# Crystalline Symmetry

here are more than 4,000 minerals on Earth. They appear in nature in two ways: without an identifiable form or with a definite arrangement of atoms. The external expressions of these arrangements are called crystals, of which there are 32 classes. Crystals are characterized by their organized atomic structure, called a crystalline network, built from a fundamental unit (unit cell). These networks can be categorized into the seven crystalline systems according to the crystal's arrangement. They can also be organized into 14 three-dimensional networks, known as the Bravais lattices.

Cubic

meet at 90° angles.

Hexagonal

Hexagonal

Bipyramid

Hexagonal Prism Combined with Hexagonal

Bipyramid

Simple Cubic

Body-centered

Cubic Network

Face-centered

Cubic Network

Network

Prism

Diamond

Three crystallographic axes

Hexagonal prisms have six sides, with 120°

angles. From one end, the cross

90º angles

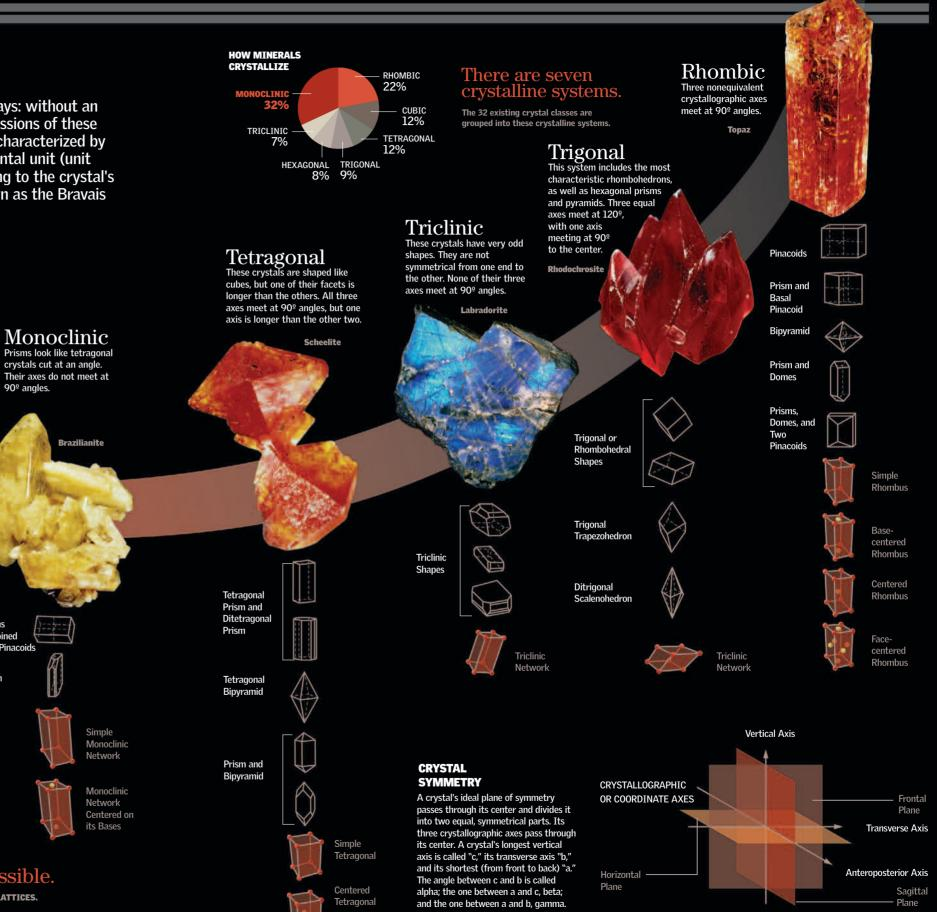
Prisms

Prism

Combined

with Pinacoid

section is hexagonal.



THESE COMBINATIONS ARE CALLED BRAVAIS LATTICES.

Only 14 network

Hexagonal

Combined with

**Basal Pinacoid** 

combinations are possible.

Prism

#### **ROCKS AND MINERALS 31**

# **Precious Crystals**

recious stones are characterized by their beauty, color, transparency, and rarity. Examples are diamonds, emeralds, rubies, and sapphires. Compared to other gems, semiprecious stones are composed of minerals of lesser value. Today diamonds are the most prized gem for their "fire," luster, and extreme hardness. The origin of diamonds goes back millions of years, but people began to cut them only in the 14th century. Most diamond deposits are located in South Africa, Namibia, and Australia.



**ROCKS AND MINERALS 33** 

#### BRILLIANCE

The internal faces of the diamond act as mirrors because they are cut at exact angles and proportions

#### FTRE

- BEZEL

STAR

TABLE

POLTSHING

13.53

10

43.3

400

55.1

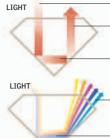
The shaping of the facets of the finished gem

CROWN

GIRDI F

PAVILLION

Flashes of color from a wellcut diamond. Each ray of light is refracted into the colors of the rainbow.



enters the diamond.

The facets of the pavilion reflect the light among themselves.

The light is reflected back to the crown in the opposite direction.

The rays divide into their components

Each color reflects separately in the crown.

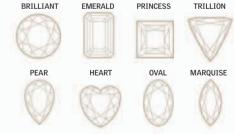
### microns (0.32 mm)

#### MEASURED VERTICALLY

THE CHEMISTRY OF DIAMONDS Strongly bonded carbon atoms crystallize in a cubic structure. Impurities or structural flaws can cause diamonds to show a hint of various colors, such as vellow, pink, green, and bluish white.

## COMMON

A diamond can have many shapes, as long as its facets are carefully calculated to maximize its



A gem of variable color, composed of silicon, aluminum, and fluorine



GARNET A mix of iron, aluminum, magnesium, and vanadium



TURQUOISE Aluminum phosphate and greenish blue copper

# **Diamonds in History**

iamonds are a sign of status, and their monetary value is determined by the law of supply and demand. First discovered by Hindus in 500 BC, diamonds gained fame in the early 20th century when they were advertised in the United States as the traditional gift from husbands to their wives. Some diamonds became famous, however, not only for their economic value but also for the tales and myths surrounding them.

#### **FINAL CUT**

13.53

43.3

#### THE TAYLOR-BURTON DIAMOND This diamond, with a weight of 69.42

carats, was auctioned in 1969. The day after buying it. Cartier sold it to the actor Richard Burton for \$1.1 million. His wife Elizabeth Taylor tripled its value when she sold it after divorcing him

#### The Misfortune of Possessing Hope

The Hope Diamond is legendary for the harm it brought to its owners since being stolen from the temple of the goddess Sita in India. According to the legend, its curse took lives and devoured fortunes. In 1949 diamond expert Harry Winston bought it and in 1958 donated it to the Smithsonian Institution, in Washington, D.C., where it can be viewed by the public.

Over the years, belief in the curse of the Hope Diamond was reinforced as its owners fell into ruin. Evalyn Walsh McLean, the last private owner of the diamond, did not sell it even after several tragedies befell her family.

died in agony of gangrene

and suffers under the curse; he

While the stone is in the hands 1918 of members of the McLean his daughters die.



Acl ear

# Legend

soon sells it.

family, the patriarch and two of



Louis XIV acquires the gem. He

Henry Hope buys the diamond



## purest of blue from the impurities, the diamond's







carats with 30 facets that merged into six facets. which, in turn, became one. This explains its me: Mountain of Light.

Coronation of the Queen

# History

In 1856 this diamond was offered to Queen Victoria as compensation for the Sikh wars. She then had it recut. The Koh-i-noor was diminished to 109 carats

**ONLY FOR WOMEN** Because this diamond was

believed to bring unhappiness to men, the superstitious Queen Victoria added a clause to her will stating that the diamond should only be handed down to the wives of future kings.

The Queen Mother's Crown



This diamond, which originated in India, now belongs to the British royal family. The raja of Malwa owned it for two centuries, until 1304, when it was stolen by the Mongols. In 1739 the Persians took possession of it. It witnessed bloody battles until finding its way back

The Great Koh-i-noor Diamond

to India in 1813, after which point it reached the gueen.



# It formerly weighed 186

#### THE LEGEND OF THE VALLEY OF DIAMONDS

Alexander the Great introduced the legend of the Valley of Diamonds to Europe. According to this ancient account, later incorporated into the book The Thousand and One Nights, there was an inaccessible vallev located in the mountains of northern India. The bed of this valley was covered with diamonds. To obtain them, raw meat was thrown in the valley and then fetched by trained birds, which would return it encrusted with diamonds.

#### Cullinan. the Greatest Find

Discovered in 1905 in South Africa, this diamond is the biggest ever found. It was sold to the government of Transvaal two years after its discovery for \$300.000 (£150.000). It was then given to Edward VII on the occasion of his 66th birthday. The king entrusted the cutting of the diamond to Joseph Asscher of The Netherlands, who divided it into 105 pieces.

9 LARGE AND **96 SMALL PIECES** Joseph Asscher studied the huge stone for six months to decide how to cut it: he then divided it into nine primary stones and 96 smaller diamonds.

#### THE GREAT STAR OF AFRICA

This gem is the second largest cut diamond in the world, weighing 530 carats. Because it belongs to the British Crown, it is on display in the Towe of London

# 530 carats

is the weight of the Cullinan I, the largest stone obtained from the original Cullinan find. It is followed by Cullinan II, which weighs 317 carats and is set in the imperial crown.

**FINAL CUT** 



# The Most **Common Minerals**

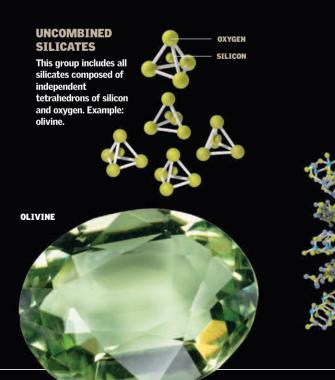
ilicates, which form 95 percent of the Earth's crust, are the most abundant type of mineral. Units of their tetrahedral structure, formed by the bonding of one silicon and four oxygen ions, combine to create several types of configurations, from isolated simple tetrahedrons to simple and double chains to sheets and three-dimensional complex networks. They can be light or dark; the latter have iron and magnesium in their chemical structures.

### **Structures**

The basic unit of silicates consists of four oxygen ions located at the vertices of a tetrahedron, surrounding a silicon ion. Tetrahedrons can form by sharing oxygen ions, forming simple chains, laminar structures, or complex threedimensional structures. The structural configuration also determines the type of exfoliation or fracture the silicate will exhibit: mica, which is composed of layers, exfoliates into flat sheets, whereas guartz fractures.

# Simple Structure


All silicates have the same basic component: a silicon-oxygen tetrahedron. This structure consists of four oxygen ions that surround a much smaller silicon ion. Because this tetrahedron does not share oxygen ions with other tetrahedrons, it keeps its simple structure.



## Complex ructure

This structure occurs when the tetrahedrons share three of their four oxygen ions with neighboring tetrahedrons, spreading out to form a wide sheet. Because the strongest bonds are formed between silicon and oxygen, exfoliation runs in the direction of the other bonds, parallel to the sheets. There are several examples of this type of structure, but the most common ones are micas and clays. The latter can retain water within its sheets, which makes its size vary with

> COMPACTED KAOLINITE









SILICATE







AUGITE

CHAINS **Clays are complex** 

minerals with a very

sheetlike structure.

fine grain and a



of silicates with complex structures. Silicas, feldspars, feldspathoids, scapolites, and zeolites all have this type of structure. Their main characteristic is that their tetrahedrons share all their oxygen ions, forming a three-dimensional network with the same unitary composition. Quartz is part of the silica group.

#### THREE-DIMENSIONAL STRUCTURE

Quartz has a complex three-dimensional structure composed only of silicon and oxygen.

LATERAL VIEW

VIEW FROM ABOVE

**RESULTING SHAPE** 

The quartz crystal to a tip (pyramid).

#### **ROCKS AND MINERALS 37**

#### MINERAL COMBINATIONS

#### DARK SILICATES

IRON AND MAGNESIUM EXAMPLE: BIOTITE

The color and heaviness of this mineral are caused by the presence of iron and magnesium ions. Known as a ferromagnesian mineral, biotite's specific gravity varies between 3.2 and 3.6.

#### LIGHT SILICATES

#### MAGNESIUM EXAMPLE: MINERAL TALC

This mineral contains variable amounts of calcium, aluminum, sodium, and potassium. Its specific gravity is, on average, 2.7-much lower than that of ferromagnesian minerals.

Calcium is added to its composition

ĈA

Iron is

Ð

added to its

composition

maintains a hexagonal shape with its six sides converging

#### A CRYSTAL OF **GREAT VOLUME**

For a quartz crystal to acquire large dimensions, it needs a great deal of silicon and oxygen, much time, and ample space.

# The Nonsilicates

ulfurs, oxides, sulfates, pure elements, carbonates, hydroxides, and phosphates are less abundant than silicates in the Earth's <u>crust. They make up eight percent of minerals, but they are very</u> important economically. They are also important components of rock. Since ancient times, some have been appreciated for their usefulness or simply for their beauty. Others are still being researched for possible industrial uses.

### Very Few in a Pure State

It is rare for native chemical elements to be found in the Earth's crust in a pure state. In general, they must be extracted from other minerals by means of industrial chemical processes. However, they can occasionally be found in rocks in a pure state. Diamonds, for instance, are pure carbon.

> ASSOCIATION The greenish color indicates the formation of copper sulfate

LCOPYRIT



1.2 inches (3 CM)

**Copper nuggets** can reach a high degree of purity.

In addition to carbon-whic In addition to carbon as diamond and graphite when crystallized-comport gold, sulfur, silver, and platinum are other classified and sulfur, silver, and platinum are other minerals that are found as native elements.

> DENDRITES **Microscopic forms** that appear when copper solidifies and crystallizes

> > LIMONITE

## Hydroxides

Known in chemical terms as a base, these types of minerals appear through the association of oxide with water. Limonite, an iron ore used as pigment because of its reddish color, and bauxite (or aluminum hydroxide) are among the most abundant hydroxides. Bauxite is the ore from which aluminum, a metal that is becoming more and more widely used, is extracted.

### **GYPSUM ROSETTE**

APATITE

Phosphates

Both apatite, used as fertilizer, and the semiprecious stone turquoise are

phosphates. These materials have a

complex structure based on an ion

associated with compound ions of

other elements.

composed of one phosphorus and four

oxygen atoms. These ions, in turn, are

Gypsum, widely used in construction, is a calcium sulfate that forms in the sea and contains water in its structure. Without water, calcium sulfate forms another mineral, anhydrite, which is also used in construction. Barytine is a sulfate from which the metal barium is extracted.

**In Alloys and Compounds** 

As was the case with silicates, it is very difficult to find rocks composed of pure nonsilicate elements-elements with atoms of only one type. The constituent elements of nature, metal and nonmetal, tend to join together and form compounds and alloys. From a chemical perspective, even ice, solidified water, is a compound of hydrogen and oxygen atoms. Some compounds are used as ores, meaning that they are mined for their constituent elements. For example, pure aluminum is obtained from bauxite. Other compound minerals, however, are used for their specific properties, which can be very different from those of each of their constituent elements. This is the case with magnetite, which is an iron oxide.

are binary compounds. One halite is table salt (or sodium chloride). Halites have many uses: fluorite is used in the ustrial production of steel, and sylvite (potassium chloride) is used as

are found in metal ores and are associated with sulfur. Examples of sulfides are pyrite (iron), copyrite (iron and copper), argentite (silver), cinnabar (mercury), galena (lead), and sphalerite (zinc).

## MAGNETITE

## xides

COPPER

Metal associations with oxygen atoms. Ilmenite, hematite, and chromite are ores from which titanium, iron, and chrome are extracted. Rubies and sapphires are extracted from corundum.

**ROCKS AND MINERALS 39** 

MALACHITE

## Carbonates

Simpler than silicates, minerals in this group are composed of a complex anion associated with a positive ion. Calcium carbonate (calcite, the main component of limestone) and calcium magnesium carbonate (dolomite) are the most common carbonates.

#### **ENCRUSTED** IN ROCK

Here crystals are encrusted in slate, a etamorphic rock.

#### STRUCTURE **OF PYRITE**

The cubic shape of crystals comes from the balanced location of iron and sulfu


"FOOL'S GOLD" was an early name for pyrite because of its glitter.

0.04 inch (1 mm)

PYRITE

# Formation and Transformation of Rocks

SUBTERRANEAN WORLD This awe-inspiring limestone cave in Neversink Pit (Alabama) looks like no other place on Earth



atural forces create an incredible variety of landscapes, such as deserts, beaches, elevated peaks, ravines, canyons, and underground caves. Settings like the one in the picture amaze us and arouse our interest in finding out what is hidden in the cave's depths. Rocks subjected to high pressure and temperatures can undergo remarkable changes. An initially igneous rock can become sedimentary and later metamorphic. There are experts who overcome every type of obstacle to reach inhospitable ROCKS OF FIRE 42-43 SCULPTED VALLEY 44-45 EVERYTHING CHANGES 46-49 DARK AND DEEP 50-51 IF STONES COULD SPEAK 52-53 METAMORPHIC PROCESSES 54-55 THE BASIS OF LIFE 56-57 DIVINE AND WORSHIPED 58-59

places, even in the bowels of the Earth, in search of strange or precious materials, such as gold and silver. They also look for fossils to learn about lifeforms and environments of the past.

# **Rocks of Fire**

gneous (from Latin *ignis*, "fire") rocks form when magma coming from the rocky mantle (underneath the crust) rises, cools, and solidifies. When magma comes to the surface as lava and solidifies relatively guickly, it creates extrusive rocks, such as basalt or rhyolite. On the other hand, when magma seeps into caves or between rock layers and slowly solidifies, intrusive igneous rocks, such as gabbro and granite, are formed. These rocks usually have thicker grains and are less dense than the extrusive ones. They are arranged in structures called dikes, sills, and batholiths beneath the surface. Igneous rocks make up most of the Earth's crust.

## **A Complex Process**

The Earth's crust is 44 miles (70 km) deep at most. Farther down, rocks are molten or semimolten, forming magma that rises through the crust and opens paths through cracks, cavities, or volcanoes. Magma can solidify when it is moving or still or when underground or expelled to the surface. All these characteristics together with different mineral compositions create a wide variety of igneous rocks.

#### **BENEATH THE SURFACE PLUTONIC ROCKS**

Most magma is underground in the form of plutons, which undergo a solidification process. This forms intrusive (or plutonic) rocks. When magma intrudes into vertical fissures, the resulting rock formations are called dikes; those between sedimentary layers are sills; and batholiths are masses hundreds of miles long. In general, intrusive rocks crystallize slowly, and their minerals form thick grains. But the solidification process will determine the structure; the rock will be different depending on whether solidification is slow (over millions of years) or fast and whether it loses or gains materials along the way.



sodium, potassium, and silica. 70% SILICA CONTENT

Composed of feldspar and

SURROUNDING

INTRUSIVE


ROCK

ROCK

GRANITE

### DIKES The structure of the rock

depends on its formation process. Thus, a rock resulting from magma intrusion into a dike will have a structure and coloring different from the rock around it because of having crystallized faster.



**MAGMA RISES** because of the melted rock's low density.

#### **ON THE SURFACE VOLCANIC ROCK**

Volcanic, or extrusive, rocks are those that reach the surface as lava because of volcanic activity. They solidify relatively quickly on the surface. Some, like the obsidians, solidify too quickly to crystallize. This class of rock is distinguished by its viscosity, caused by the low silica content and dissolved gas at the moment of eruption, which give these rocks a particular texture. Highly liquid lava, such as basalt, usually covers large surfaces because it solidifies on the outside while still remaining fluid underground.



DIKE Formed by magma that intruded into a vertical fracture

PLATEAU Composed of rhyolitic volcanic lava (rich in silicon)

CALDERA Collapsed volcanic crater covered with

STOCKS are massive plutons smaller than batholiths

BATHOLITH

can be an old magma chamber that has solidified over thousands of years.

#### **ROCKS AND MINERALS 43**

BASALT ROCK originates from highly liquid fluid magma that 50% SILICA CONTENT According to the SILICA CONTENT type of lava

### ASH CONE

Composed of pyroclasts of the volcano itself

> is located between superficial lavers.

VOLCANIC DUTCROPPIN

SOI TO PACK

## $2,550^{\circ}$ F $(1,400^{\circ} \text{ C})$

MAGMA TEMPERATURE AT A DEPTH OF 125 MILES (200 KM)

### **Bowen's Reaction Series**

Different magma materials solidify at different temperatures. Minerals with calcium, iron, and magnesium crystallize first, giving them a dark coloring (olivine, pyroxene). But sodium, potassium, and aluminum crystallize at lower temperatures, remaining in the residual magma until the end of the process. They are present only in pale-colored rock, which crystallizes

RICH IN

CALCIUN

later. Sometimes different stages of the process can be seen in the same rock.

AGATE ROCK

LAST LAYER TO CRYSTALLIZE

COOLING OF MAGMA

FIRST LAYER TO CRYSTALLIZE DICH IN

# **Sculpted Valley**

osemite National Park is located 200 miles (320 km) east of San Francisco, California. This park is known worldwide for its granite cliffs, waterfalls, crystalline rivers, and forests of giant sequoias. It covers an area of 1,190 square miles (3,081 sq km) and extends along the eastern slopes of the Sierra Nevada range. Yosemite National Park has over three million visitors every year.

ASCENT

ELEVATION

Ten million years ago, the Sierra Nevada underwent a tectonic

V-SHAPED

SLOPES

elevation that caused the

batholith to emerg

### Yosemite

This park has an average elevation of 1,300 to 2,000 feet (400-600 m) above sea level. The geology of the area is mostly composed of a granitic batholith, but five percent of the park is composed of formations from the metamorphism of volcanic and sedimentary rocks. Erosion at different elevations and fracture systems created valleys, canyons, hills, and other current geological formations. The wide separation between fractures and joints is caused by the amount of silica present in the granite and in the metamorphic rocks.

#### FORMATION OF THE LANDSCAPE

Erosion in the joints resulted in valleys and canyons. The strongest erosive forces of the last several million years have been glaciers, which changed the V-shaped valleys created by rivers into U-shaped glacial valleys.

#### BATHOLITH FORMATION Almost all rocky formations

Almost all rocky formations at Yosemite Park are composed of granite; they belong to the original batholith.

GRANITE

### 103 Million Years

EL CAPITAN 300-foot-high (1,000 m) granite cliff used for mountain climbing

### 87 Million Years Ago

HALF DOME Granite monolith of unique beauty. It is lower than El Capitan, being 2,160 feet (660 m) high.

# **616** feet (188 m)

103

Million

Years Ago

One of the main rock

scratched granite walls

formations, with

compacted and

BRIDAL VEIL FALLS — This huge waterfall formed as a consequence of glacial thaw in a "hanging" valley.

EROSION One million years ago, the descending flow of glacial ice gave the valley a U shape.

U-SHAPED GLACIATION



ROCK Compact granite forming a large batholith

FISSURE — Produced by erosion at rock joints



#### YOSEMITE NATIONAL PARK

United States Latitude 37° N Longitude 119° W

Location	California
Surface	1,190 square miles (3,081 sq km)
Visitors in 2005	3,380,038
Opened on	9/25/1890
Administered by	National Park Service
-	

#### CASCADES

Some rock formations in the park serve as platforms for waterfalls, especially in April, May, and June when the snow melts upstream. The valley has nine waterfalls, five of which are over 1,000 feet (300 m) high; Yosemite Falls is 2,600 feet (800 m) high. This is the highest waterfall in North America and the third highest in the world.

#### FOREST

The park has three groves of giant sequoias among other species.

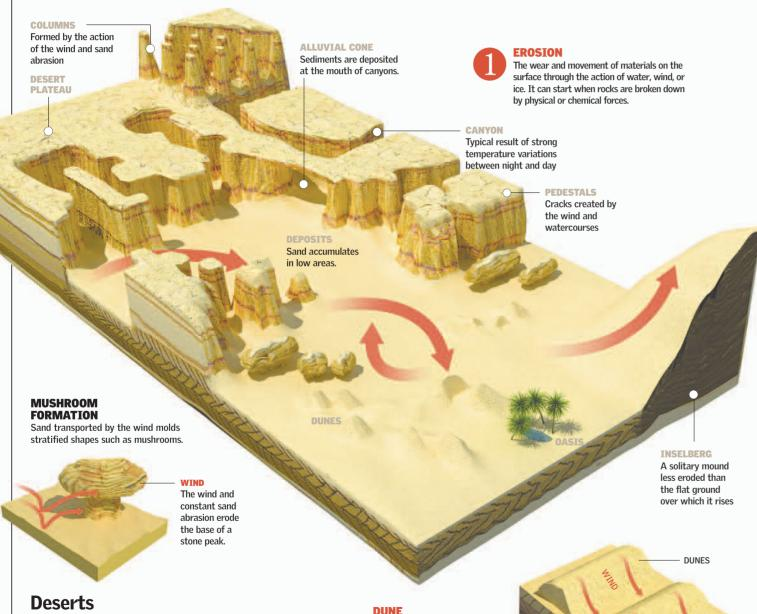


#### FISSURES

The erosion at rock joints causes fissures within them, and this process leads to the formation of valleys and canyons. The downward flow of the glacial mass of ice cut and sculpted the valley into a U shape. Today this unique landscape attracts great numbers of visitors.

# **Everything Changes**

ind, ice, and water. These natural elements cause great changes in the Earth's landscape. Erosion and transportation are processes that produce and spread rock materials. Then, when these materials settle and become compacted, new rocks are created, which in turn will revert to sediment. These are sedimentary rocks: the most widely known rocks, they cover 70 percent of the Earth's surface. By observing sedimentary rocks of different ages, scientists can estimate how the climate and the environment have changed.



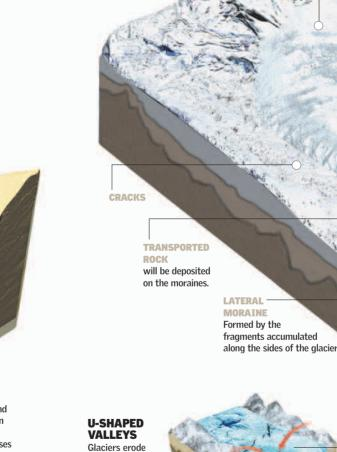
The largest environments sculpted by wind are the deserts. Because of the scarcity of water and the widely varying temperatures, the rock is broken down by physical forces. Rocks fragment and are swept to low-lying areas by occasional water currents. Then sand and mud will be swept away by the wind in a process called deflation. Through this process particles can be transported into semiarid regions.

#### DUNE EROSION

By transporting sand grains from the crest of the ridge, the wind moves the dunes. The grains can be transported up to 100 feet (30 m) per year.

ACCUMULATED

SEDIMENTS



TRANSPORT OF SEDIMENTS

DESERT TINY GRAINS

In the desert, the wind

moves particles in three

ways: suspension (very

fine grains and dust),

transport (the most

**GLACIAL CIROUE** 

At the upper end

of the valley, the

walls erode in a

semicircular form

along the surface.

basic way), and sliding

valleys, forming a U shape because erosion is greatest at the bottom.

LACIER Mass of ice that flows down over a landmass.

#### Glaciers

These huge ice masses form on the ground, slowly moving downward through the action of gravity. As they advance, they carry away rocks in their path. At the head of a glacier valley, the walls erode in a semicircle, forming what is called a glacial cirgue. The simultaneous, progressive erosion of the walls creates a pyramidal horn, or peak. The valleys through which a glacier has passed are U-shaped instead of the V shape typical of the erosion of river valleys.

#### GLACIER FINE AND HETEROGENEOUS Glaciers transport rock

SAND

WIND

**3 TNCHES** 

(10 CM)

fragments, which accumulate in moraines. They are made up of a heterogeneous material called till, which, together with rocks, is carried along by the glacier.



#### 160 FFFT (50 M)

#### TRANSPORT

After erosion, fragments are transported to an area where they will be deposited. In deserts, the wind transports the sand grains, forming dunes; with glaciers, the debris forms frontal and lateral moraines.

#### SI OPFS

Rocks fall from slopes onto glaciers. They are included in the material that makes up the moraine.

#### CENTRAL MORAINE

forms when two valley glaciers meet, creating only one mass of ice.

#### FINE SEDIMENT is deposited under the glacier and at its front end. The deposited

ERRATICS are large rock fragments that the glacier transports and deposits.

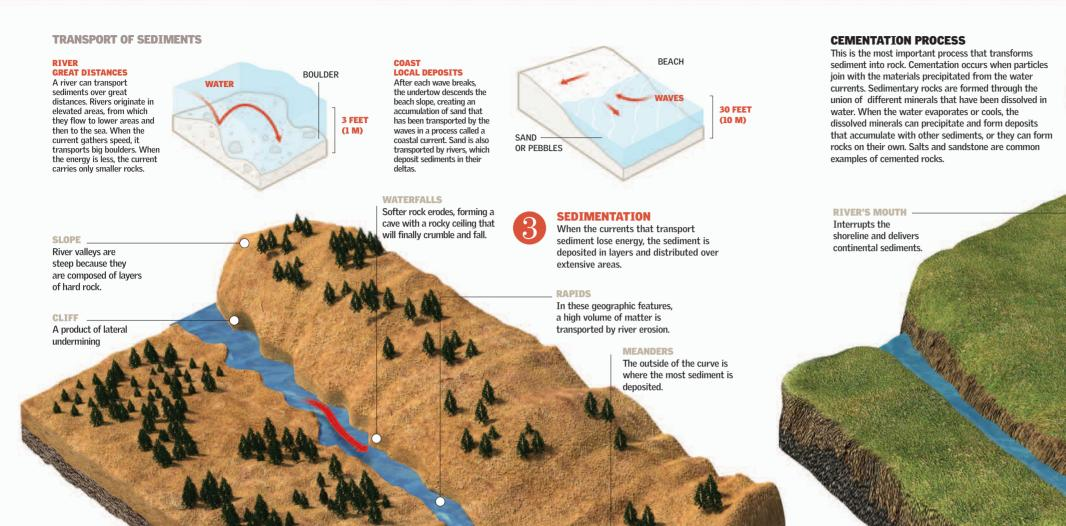
#### **TERMINAL** MORAINE

Rocks that fall onto the glacier, along with the rock it was already carrying, accumulate at the front of the glacier and form what is called a terminal moraine

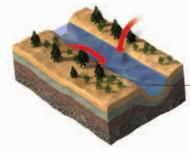
ACCUMULATED SEDIMENTS

material is called till.

GLACIER



#### **FORMATION OF** V-SHAPED VALLEYS Unlike glacial valleys, which are eroded in the shape of a U, river valleys are V-shaped.



#### ALLUVIA PLAIN Composed of sediments

RIVER Close to the river's source, the current is very strong, and it erodes and digs into the riverbed to form V-shaped valleys.

### **Rivers**

Close to their source, rivers flow through areas of high elevation. The water descends there with great force and energy, which enables the current to transport large boulders. At low elevations, rivers flow more smoothly over sediments, forming meanders and eroding laterally. On reaching the coast, rivers deposit sediments and form estuaries or deltas.

DELTA FORMATION

The sediment deposited

at the river's mouth creates a delta, an area with sandbars through which the river flows in various directions.

SEDIMENTARY DEPOSITS

INITIAL PHASE

FINAL PHASE

**COASTAL PLAIN** A plain that usually lies inward from beach

#### ESTUARY Former river valley that is now flooded. It offers the necessary conditions for depositing much

#### UNDERWATER SLOPE

Along the coast, the effects of erosion caused by waves are easy to spot. Cliffs are created through the erosive action of the waves against the base of coastal terrain. As the erosion progresses, the undermining of the cliff's base leaves higher rock layers jutting outward, which then collapse. The cliff recedes, leaving a flat surface in the form of a bank called an abrasion platform.

Coasts

Cean coasts are the most changing landscapes in the Earth's geography thanks to a process called coastal drift. The elements that build up the coastline-wind, rain, and waves-also erode and mold it. Thus, the waves that bring the sediments that form beaches and carry them away are the same waves that can create or knock down a cliff or cave. Its remnants will be the building material for another beach, along with the sediment that comes from rivers and their deltas.

Beaches are formed from the gradual deposits of waves in low-energy coastal zones. They can be made of fine sediment. such as mud and sand, or of larger materials, such as boulders.

**ROCKS AND MINERALS 49** 

MINERAL

DEPOSITS

SEDIMENT

BANKS

SEPARATION BY WEIGHT



#### COMPACTION

The successive layers of sedimentary deposits compact the lower ones by exerting pressure on them. This gives rise to diagenesis and lithification, processes that will form new rock.

#### MARINE ABRASION

PLATFORM Flat surface created by a receding cliff

> CAVE Caves are cut into the rock through abrasion.

CLIFFS

originate through the erosive action of the waves against the base of coastal terrain.

SEDIMENTARY DEPOSIT Accumulation of sediments transported by coastal (longshore) drift

> LAYERS Different layers of lithified sediments

> > WAVES

 $\bigcirc$ 

**BEACH FORMATION** 

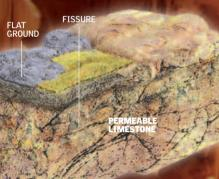
ACCUMULATED SEDIMENTS

# Dark and Deep

cave is a hollow space created essentially through the chemical action of water on a soluble, usually chalky, material. Caves have three structures: stalactites (conical structures that hang from the cave ceiling), stalagmites (structures that jut from the cave floor), and columns (created when stalactites and stalagmites join). The cycle of cave formation is called the karst cycle, which lasts a total of around one million years. For this reason, young, active caves have noisy streams and cascades, whereas old caves are silent wonders decorated with stalagmites, stalactites, and columns.

### **The Karst Cycle**

When water dissolves high calcium content rock through the corrosive effect of carbonic elements. Water is filtered acid, it forms networks of conduits and galleries. The initial fissures widen not only through this chemical process but also mechanically through the that conn



IMPERMEABLE ROCK

#### 2 INITIAL CAVE

Water, following the contour of the terrain, forms an underground river. The first calcite or calcium carbonate deposits start to form in the shape of stalactites.

abras levels, leaving in its wake open levels and separated by vertica that connect the different level

is filtere<mark>d.</mark> This <u>starts the</u>

DEPOSITS

SINKHOLE VAULT

#### 3 EXTENDED CAVE SYSTEM

Formed when several tunnels are joined together. Sometimes the surface of the soil starts to sink, creating sinkholes. If the cave extends below the water table, tunnels are formed.

STALAGMITE Water droplets containing dissolved carbonate create stalagmites as they drip down.

COLUMN

If stalactites

and stalagmites

arow until they

(39 m)

IN THE WORLD

130 feet

THE HIGHEST COLUMN

join together, they become

columns.

### 100 feet (30 m)

THE TALLEST STALAGMITE IN THE WORLD

#### **Stalactite** Formation

Limestone is a rock compose almost exclusively of calcium a weak acid. When filtered, it can dissolve limestone over time. If this water drips into a cave, it loses can dioxide to the air and deposits the excess calcium in stalactites and stalagmites, thereby maintaining chemical equilibrium. Stalactites are excellent examples of chemical sedimentary rocks.



EAL TEMPERATURE THE PRECIPITATION OF CARBONATE

> STALACTITES can form on ceilings and cement floors, although they form much faster in a cave's natural environment that contains carbon-rich solutions.

23 feet (7 m)

THE BIGGEST STALACTITE IN THE WORLD

### **Other Formations**

A passing underground current forms two types of landscape: canyons and tunnels. Underground rivers and waterfalls above the water table create deep, undulating canyons by eroding and dissolving limestone and by abrading the rock layers with sediment. Below the water table, caves are full of water that moves slowly, dissolving walls, floors, and ceilings of carbonate rock to create tunnels

DRY GALLERY TUNNEL

**ROCKS AND MINERALS 51** 

WATER DROPLET Every stalactite starts from a simple water droplet containing dissolved salts.

CALCITE When the droplet falls, it leaves behind a narrow calcite trail.

2

3

MORE LAYERS Each successive drop that falls deposits another fine calcite layer.

4 INTERIOR TUBE The layers form around a narrow pipe (0.02 inch [0.5 mm]) through which the water seeps.

5 STALACTITE If many droplets are ited over this pipe stalactites are formed.



CANGO CAVES SOUTH AFRICA Latitude 33º S Longitude 18º E

Length	3.3 miles (5.3 km)
Depth	200 feet (60 m)
Location	East of Cape Town

#### CANGO CAVES

Isolated in a narrow strip of limestone from the Precambrian, in the highlands of Oudtshoorn, the Cango Caves are remarkable for their abundant deposits of calcite. They are left over from a larger channel below the water table. This channel dried up when the neighboring surface valleys were worn down to lower levels. The impressive stalagmites were then formed ..

# If Stones Could Speak

ock strata form from sediments deposited over time in successive layers. Sometimes  $| \rangle$ these sediments bury remains of organisms that can later become fossils, which provide key data about the environment and prehistoric life on Earth. The geologic age of rocks and the processes they have undergone can be discovered through different methods that combine analyses of successive layers and the fossils they contain.

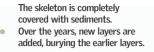
### **GRAND CANYON**

Colorado River Arizona Latitude 36° N Length 112° W


#### CONTINUITY

The Grand Canvon tells the history of the Earth in colorful layers on its walls The Colorado River has been carving its way through the plateau for six million years. The layers along the river provide an uninterrupted account of geological history.

When it dies, an animal can be submerged on a riverbed, protected from oxygen. The body begins to decompose.







### **Rock Layers and** the Passage of Time

Rock layers are essential for time measurement because they retain information not only about the geologic past but also about past life-forms, climate, and more. The principle of original horizontality establishes that the layers of sediment are deposited horizontally and parallel to the surface and that they are defined by two planes that show lateral continuity. If layers are folded or bent, they must have been altered by some geologic process. These ruptures are CARBONIFEROUS called unconformities. If the continuity between layers is interrupted, it means that there was an interval of time and, consequently, erosion in the layer below. This also is called unconformity, since it interrupts the horizontality principle.

TONTO GROUP

CAMBRIAN

RECAMBRIAN

DEVONTAN

Period

PERMIAN

TRILOBITES

are extinct arthropods. They were solitary marine creatures, and they had a segmented body and an exoskeleton of the protein chitin, with pairs of jointed limbs. Together with graptolites they are one of the most characteristic fossils from Paleozoic marine sediments.



#### PRINCIPLE OF SUCCESSION

Zoroaster Granite

Fossils succeeded one another in a definite order, which makes it possible to date past events. The existence of identical fossils on different continents helps establish correlations and assigns the same age to widely separated geographic areas.

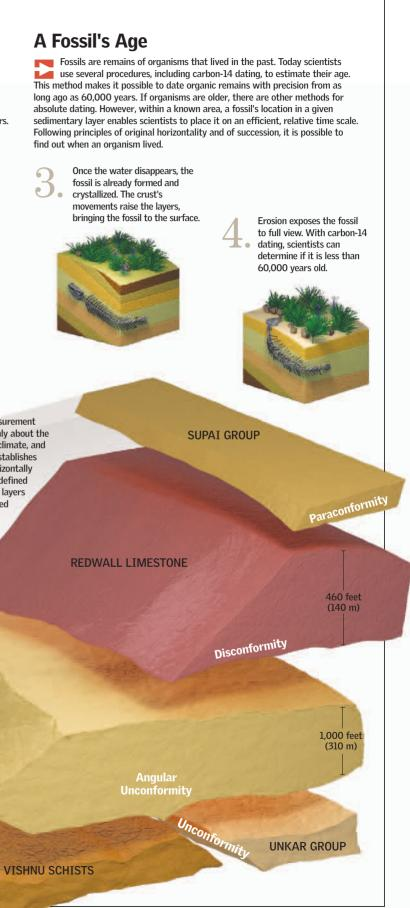
**TEMPORA** HIATUS Unconformity between the Tonto Group and the **Redwall Limestone indicates** a temporal hiatus. Between the Redwall Limestone and the Supai Group, there is

temporal continuity.

Muav Limeston

Bright Ang

Colorado River



# **Metamorphic Processes**

hen rocks are subjected to certain conditions (high pressure and temperature or exposure to fluids with dissolved chemicals), they can undergo remarkable changes in both their mineral composition and their structure. This very slow process, called metamorphism, is a veritable transformation of the rock. This phenomenon originates inside the Earth's crust as well as on the surface. The type of metamorphism depends on the nature of the energy that triggers the change. This energy can be heat or pressure.

## 570° F (300° C)

SLATE Aetamorphic rock of low grade hat forms through pressure t about 390° F (200° C). comes more compact

## 930° $(500^{\circ} \text{ C})$

SCHIST Very flaky rock produced by temperatures and depths greater than six miles (10 km). The minerals

### **Regional Metamorphism**

As mountains form, a large amount of rock is deformed and transformed. Rocks buried close to the surface descend to greater depths and are modified by higher es and pressures. This metamorphism covers ds of square miles and is classified according to the temperature and pressure reached. Slate is an example of rock affected by this type of process.

ermediate Crust

Lower Crust

# **Dynamic Metamorphism**

SCOTLAND, United Kingdom Latitude 57° N Longitude 04° W

Scotland was raised in the Caledonian orogeny 400 million years ago. This pressure produced the gneiss shown in the photo. The least common type of metamorphism, dynamic metamorphism happens when the large-scale movement of the crust along fault systems causes the rocks to be compressed. Great rock masses thrust over others. Where they come in contact new metamorphic rocks, called

cataclasites and mylonites, are formed.

PRESSURE As the pressure increases on the rocks, the mineralogical structure of rocks is reorganized, which reduces their size.

Hornfels Marble

## 1,200° F (650° C)

**GNEISS** Produced through highly metamorphic processes more than 12 miles (20 km) eneath the surface, it involves extremely powerful tectonic forces and temperatures near the melting point of rock.

# 1,470° F (800° C)

#### FUSION At this temperature, most rocks start to melt until they become liquid.

### **Contact Metamorphism**

Magmatic rocks transmit heat, so a body of magma can heat rocks on contact. The affected area, located around an igneous intrusion or lava flow, is called an aureole. Its size depends on the intrusion and on the magma's temperature. The minerals of the surrounding rock turn into other minerals, and the rock metamorphoses.



#### TEMPERATURE

The closer the rock is to the heat source and the greater the temperature the higher the degree of metamorphism that takes place.

# The Basis of Life

rganisms are born, live, reproduce, and die on a natural layer of soil. From this layer, crops are harvested, livestock are raised, and construction materials are obtained. It establishes the link between life and the mineral part of the planet. Through the action of climate and biological agents, soil forms where rocks are broken down.

### **Types of Soil**

RANKER In the soil we find bedrock materials that have been develops on top of slightly altered bedrock. It is typical in high mountains, especially if it forms on granite or other acidic rocks



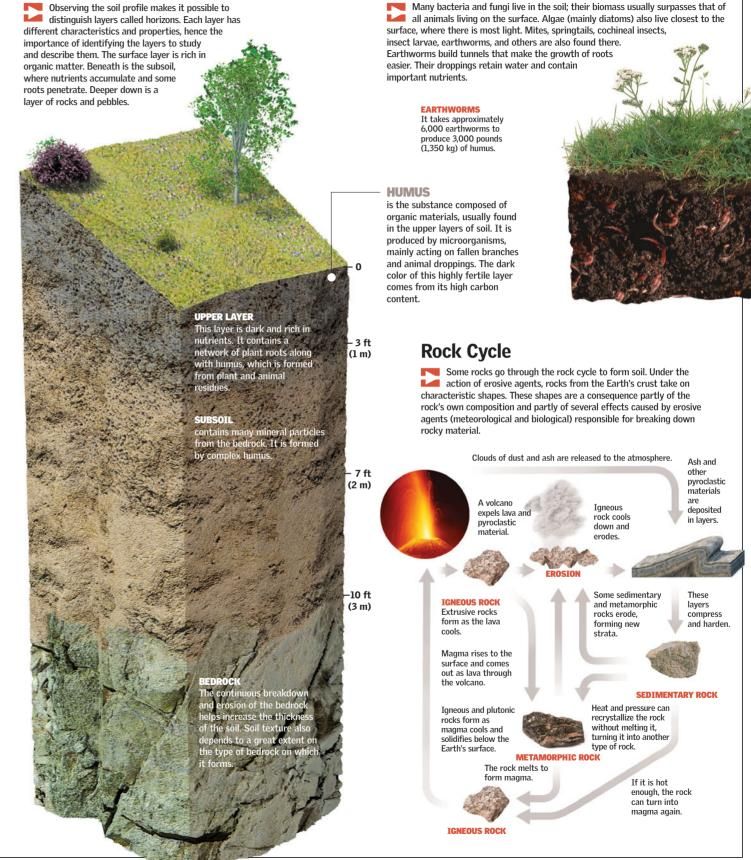
300 years

The time needed for the natural

formation of soil with its three

basic lavers, or horizons,

**Different Characteristics** 



greatly altered by air and water, living organisms, and decomposed organic materials. The many physical and chemical transformations that it undergoes produce different types of soil, some richer in humus, other with more clay, and so on. The soil's basic texture depends to a great extent on the type of bedrock from which the soil is formed

PERMAFROST Areas near the poles The soil is saturated with frozen water. In the parts that thaw, big puddles are formed. Because of its characteristics, many animals cannot live there

20%

DESERTIC Arid soil Containing very little humus, it rests directly on mineral deposits and rock fragments.

14% of the vorld's land

#### LATERITE

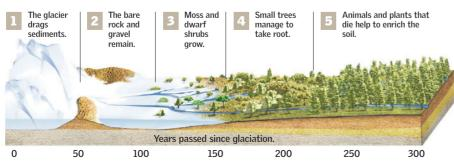
Typical tropical soil

With abundant rains and humidity in these zones, the soil is well drained. The rain leaves a mix of oxides and hydroxides of aluminum, iron, manganese, nickel, and other minerals in the soil. This represents 70 percent of the world's iron reserves.

#### **HOW IT FORMS**

Much of the Earth's crust is covered with a layer of sediment and decomposing organic matter. This layer, called soil, covers everything except very steep slopes. Although it is created from decomposing plant and animal remains, the soil is a living and changing system. Its tiniest cavities, home to thousands of bacteria, algae, and fungi, are filled with water or air. These microorganisms speed up the decomposition process, turning the soil into a habitat favorable to plant roots as well as small animals and insects.





### Living Organisms in the Soil

# **Divine and Worshiped**

ormed millions of years ago, some rocks enjoy the privilege of being considered deities. Pagans, Christians, Muslims, and Aborigines of Australia base part of their beliefs on the myths, properties, or legends of a rock. Among the best known are Uluru (Ayers Rock), the Black Stone located in the cube-shaped sepulcher of the Ka`bah, and the rocks of Externsteine, a destination of Christian pilgrimages and a sacred site for many ancient pagan religions. Their origins are described and studied in theology as well as in geology. Resistant to the passing of time, they are transformed into myths that remain to the present.

## Beliefs

Each crack, protuberance, or groove of a rock has meaning to Aborigines. For example, a rock's orifices symbolize the eyes of a dead enemy.



**ULURU-KATA TJUTA NATIONAL PARK,** Australia

> tude 25° S gitude 131° E

The great reddish rock of Uluru was created during the Alice Springs orogeny, 400 million years ago. The sandstone and conglomerates that formed the ancient alluvial fans folded and fractured deeply, turning horizontal layers on their ends.

#### Externsteine

Made of oddly twisted limestone rocks, Externsteine is located in the Teutoburg Forest north of the Rhine River in Rhineland, Germany. It was the place of heroic myths and German legends. It is also related to the Scandinavian Eddas and, during Nazism, to the Aryan myth. According to popular belief, the stones were placed there at night by giants; they were then burned by the devil, which explains their grotesque appearance.

MUSLIM TRADITION Muslims who have the necessary means are expected to go to Mecca at least once in their lives.

the height of the Externsteine formation. It consists of five inestone pillars, riddled with caves, bassages, and secret chambers.

feet

#### Uluru

Sacred place for Australian Aborigines for thousands of years, Uluru (Ayers Rock) is four miles (9.5 km) in circumference and rises 1,100 feet (340 m) above the Australian desert. Uluru was discovered by Caucasians in 1872 and renamed Ayers Rock in honor of the Australian Prime Minister Henry Ayers. In this enormous sandstone mass, dozens of dream paths traversed by the Aborigines and the paths already traveled by their ancestors in the past converge through a series of myths. In this manner, all the sacred places are connected. On the rock are forms such as Kuniya women and the wounded head of the Liru warrior, among others.

#### **CAVE PAINTINGS**


Uluru contains some of the most representative features of the ancestral history of the Aborigines. The caves surrounding the base of the rock have some Aboriginal paintings illustrating the paths and limits of the Dream Time. Many carvings in the caves are considered to be of divine origin.

## The Black Stone of the Ka`bah

Located in one corner of the Ka'bah, the Black Stone is the most sacred treasure of the Islamic world. The Ka'bah is a cubic building located in Mecca, toward which Muslims face as they pray five times a day. The stone's exposed surface is 6 x 8 inches (16 x 20 cm), and its pieces are held together by a frame with a silver band. Muslims relate its origin to Adam and say that Abraham and his son Ishmael built the Ka'bah, but it was the Prophet Muhammad who converted Mecca into the sacred center of Islam in the 7th century.

# **Classes of Rocks**

BEAUTIFUL AND STRANGE The inside of a geode, a rock filled with crystals, usually displays a beautiful formation HOW 1 IGNEO MARII COLLE



ifferent types of rocks can be distinguished based on their luster, density, and hardness, among other properties. A geode looks like a common rock on the outside, but when it is cut in half, a fantastic range of colors and shapes can be revealed. The several classes of rocks can also be grouped according to how they formed, giving us the categories of igneous, metamorphic, and sedimentary rocks. Most characteristics of rocks depend on their constituent minerals. There are also organic rocks, formed through the

- HOW TO IDENTIFY ROCKS 62-63
- **IGNEOUS ROCKS 64-65**
- **MARINE SEDIMENTS 66-67**
- COLLECTION OF DETRITAL ROCKS 68-69

ORGANIC ROCKS 70-71 COMMON METAMORPHIC ROCKS 72-73 INCREDIBLE PETRA 74-75

accumulation of the remains of organisms that decomposed millions of years ago. Coal and some types of carbonate and siliceous rocks are part of this group. ANGULAR

Rocks have this shape

when they have not been

# How to Identify Rocks

ocks can be classified as igneous, metamorphic, or sedimentary according to the manner in which they were formed. Their specific characteristics depend on the minerals that constitute them. Based on this information, it is possible to know how rocks gained their color, texture, and crystalline structure. With a little experience and knowledge, people can learn to recognize and identify some of the rocks that they often see.

### Color

The color of a rock is determined by the color of the minerals that compose it. Some colors are generated by the purity of the rock, whereas others are produced by the impurities present in it. Marble, for instance, can have different shades if it contains impurities

#### **Shapes**

The final shape that a rock acquires depends to a great extent on its resistance to outside forces. The cooling process and subsequent erosion also influence the formation of rocks. Despite the changes caused by these processes, it is possible to infer information about a rock's history from its shape.

Age Being able to accurately determine the age of a rock is very useful in the study of geology.

#### ROUNDED The wear caused by

erosion and transport gives rocks a smooth

## Fracture

When a rock breaks, its surface displays fractures. If the fracture results in a flat surface breaking off, it is called exfoliation. Rocks usually break in locations where their mineral structure changes.

### WHITE MARBLE IMPURITY WHITE MARBLE PEGMATITE

WHITE MARRIE

### **Mineral Composition**

Rocks are natural combinations of two or more minera The properties of rocks will change in accordance with their mineralogical composition. For instance, granite contains quartz, feldspar, and mica; the absence of any of these elements would result in a different rock.

#### CRYSTALS

form when a melted rock cools and its chemical elements organize themselves. Minerals then take the shape of crystals. **ROCKS AND MINERALS 63** 

#### WHITE

If the rock is a marble composed of pure calcite or dolomite, it is usually white.

#### BLACK

Various impurities give rise to different shades in the marble

### Texture

refers to the size and arrangement of grains that form a rock. The grains can be thick, fine, or even imperceptible. There are also rocks, such as conglomerates, whose grains are formed by the fragments of other rocks. If the fragments are rounded, there is less compaction, and the rock is therefore more porous. In the case of sedimentary rocks in which the sedimentary cement prevails, the grain is finer.



is the size of th al parts of a A rock's grai

# Igneous Rocks

ormed from magma or lava, igneous rocks can be classified according to their composition. This classification specially takes into account: the relative proportion of silica, magnesium, and iron minerals found in these type of rocks; their grain size (which reveals how fast they cooled); and their color. Rocks that contain silica, along with much quartz and feldspar, tend to have pale colors; those with low silica content have dark colors created by iron and magnesium-containing minerals, such as olivine, pyroxene, and amphiboles. A rock's texture is determined by the configuration of its crystal grains.

#### **Underground: Plutonic or Intrusive Rocks**

Rocks of this type formed through the solidification of magma masses deep within other rocks. In general, they have undergone a slow cooling process in the Earth's crust, which has permitted the formation of pure mineral crystals large enough to be seen with the unaided eye. Usually they display a compact structure and have low porosity. Depending on the composition of the magma, there are acidic plutonic rocks (rich in silicon) or basic rocks (with low silicon content). Granite is the most common type of intrusive rock.



PERIDOTITE

This rock is mainly composed of olivine (which gives it a greenish color) and pyroxene. It is less than 45 percent silicon and is rich in magnesium, a very light metal. It is abundant in the upper layers of the mantle (at a depth of about 40 miles [60 km]) as a residue of old crust.

MACROPHOTOGRAPHY OF GRANODIORITE



MACROPHOTOGRAPHY OF PINK GRANITE

#### GRANITE

This rock is formed by big grains of feldspar, quartz, and mica. Its lightcolored components indicate an abundance of silicon and that the rock is acidic. Because of its great resistance to wear, granite is often used as a construction material.

1 mile (1.6 km)

THE MINIMUM DEPTH AT WHICH GRANITE FORMS

#### GABBRO

This rock contains ferromagnesian minerals, such as olivine, pyroxene, and augite, which form dark-colored crystallizations, and feldspars, which give a white coloring to some of its parts. Gabbro generally solidifies slowly, leaving it with thick grains.



#### GRANODIORITE

This rock is often confused with granite, but it is grayer since it contains larger numbers of quartz and sodic plagioclase crystals than it does feldspar. It has thick grains and contains dark crystals called nodules.

#### **Dikes and Sills: Rocks Formed in Seams**

Some types of igneous rocks are formed from ascending magma that solidifies in seams or fissures. The resulting sheetlike body of rock is called a dike if it has a vertical orientation or a sill if it has a horizontal orientation. The composition of these rocks is similar to those of intrusive and extrusive rocks. In fact, like dikes and sills, intrusive and extrusive rocks can also form in cracks. However, the manner in which the materials in a sill or dike solidify causes them to form crystalline structures different from those of their volcanic and plutonic relatives.



PEGMATITE IS NATURALLY SMOOTH.

#### PEGMATITE

This very abundant, acidic rock has a mineral composition identical to that of granite. However, its solidification process was very slow, thus enabling its crystals to grow to a size of several feet.

#### **Extrusive Rocks, Products of Volcanoes**

Extrusive rocks form through the fast cooling of magma on or near the Earth's surface. Their structure and composition are closely related to the volcanic activity in the areas where they emerge. Because they are typically products of a fast solidification process, they usually have a very fine grain. When they are expelled from a volcano, they do not have a chance to crystallize before they cool, so they acquire a vitreous (glasslike) texture.

#### PUMICE

This rock is produced from lava with a high silicon and gas content, which gives it a foamy texture. This explains its porous consistency—acquired during rapid solidification—which enables it to float in water.



#### OBSIDIAN

This rock is black; its shades vary in accordance with its impurities. Because it undergoes rapid cooling, its structure is vitreous, not crystalline; thus, it is commonly called volcanic glass. Strictly speaking, obsidian is a mineraloid. It was often used to make arrowheads.

GEOMETRIC PRISMS These prisms were formed in the Giant's Causeway (Northern Ireland) through contraction, expansion, and rupture of basaltic lava flows that crystallized gradually.

### Hexagon

THE MOST COMMON SHAPE INTO WHICH BASALT CRYSTALLIZES



#### **ROCKS AND MINERALS 65**



### Index

PEGMATITE IS ASSOCIATED WITH THE PRESENCE OF GEMS AND RARE METALS.

#### BASALT

This rock forms most of the oceanic crust. Its low silicon content gives it its characteristic dark color (between blue and black). Its rapid cooling and solidification gives it a very fine grain. Because of its hardness, it is used to build roads; it is not, however, used to make paving stones because it is too slipperv. CRYSTAL JOINED BY VITREOUS MASS

#### PORPHYRITICS

These rocks solidify in two phases. In the first, slower phase, thick phenocrystals form. Then in the second phase, the phenocrystals are dragged along by magma, which causes the formation of smaller, vitreous crystals. The name porphyritic alludes to the color purple.

# **Marine Sediments**

S edimentary rocks can also form through the accumulation and lithification of organic remains. The most common example is coral reefs, which develop underwater, surrounding the coasts of many temperate seas. Many limestone rocks also originate this way; they are made of calcium carbonate (calcite) or calcium and magnesium (dolomite). Because of their porous consistency, they often serve as repositories for fossil fuels, which are also of organic origin. Other rocks, like coquina, form through the accumulation of fragments of marine shells, lithified over time as materials filled and cemented their interstices.

COQUINA

### 68° F (20° C)

MINIMUM WATER TEMPERATURE NEEDED FOR THE FORMATION OF CORAL REEFS

CALCITE

### **Coral Reefs**

are rocky structures resistant to the action of waves and to the movement of the water. They are formed and/or colonized by photosynthetic organisms and marine animals, some of which have calcareous skeletons, as in the case of coral polyps. These soft organisms, related to anemones and jellyfish, live in colonies. When their solid calcareous skeletons sediment, they turn into calcite. They live in symbiosis with single-celled algae known as zooxanthellae.

REEF \_\_\_\_\_

CONTINENTAL SHELF

#### FROM SEDIMENT TO ROCK

Under pressure from overlying layers, sediments are compacted and lithified, reducing their volume by 40 percent. Other substances dissolved in water (calcite, silica, and iron oxide) fill up the interstices between the particles of sediments, and when the water evaporates, cementation occurs.

#### **CORALS IN ARIZONA**

In the first phase of the Paleozoic Era (500 million years ago), the current mountainous region of the American West was a coastal area with much cor activity. This is how the abundant calcareous formations that can be seen today in Arizona's Grand Canyon originated. These formations also coexist with much younger rocks.

> Paleozoio Coastal Area

Old Reefs —

Current State Boundary Current Coastal Boundary

BRAIN CORAL

BARRIER REEF PARALLEL TO THE COAST

FLAT CORAL Corals typically grow in colonies and create reefs, layer by layer.

3 feet

THE HEIGHT THAT A REEF CAN GROV TOWARD THE SURFACE IN ONE YEAR





Branched Polyp

#### Pearl, Jewel of the Sea

In order to protect themselves from the intrusion of a foreign body—such as a sand grain that becomes lodged between their mantle and shell—bivalve mollusks cover the intruding object with alternating concentric layers of protein (conchiolin) and calcite. This process ultimately yields a pearl. Fine pearls are produced by pearl oysters (Pinctada) in the warm, clear waters of tropical seas.

LAYERS OF MOTHER-OF-PEARL Combination of calcite and a protein called conchiolin

Oyster

Sand

Motherof-Pearl

Pearl (Interior)

2 **PEARL LUSTER** results from the optical properties of crystallized motherof-pearl. Enveloping Motion

**Natural Pear** 

# **Collection of Detrital Rocks**

mong the sedimentary rocks, detrital rocks are the most abundant. They form through the agglomeration of rounded fragments (clasts) of older rocks. Depending on the size of the clasts, they are classified as (from smallest to largest) pelite, lutite and limestone, sandstone, and conglomerates. The analysis of their components, cementation matrix, and arrangement in layers makes it possible to reconstruct the geologic history both of the rocks and of the areas in which they are found. Some break off easily and are used in industrial processes and construction as rock granules, whereas others are appreciated for their toughness and hardness.

#### Clay, Lime, and Ash

These materials form the less porous, fine-grained detritic rocks. Lutites are rocks of clay, composed of particles whose diameter does not exceed 0.0002 inch (0.004 mm). In general, they are compacted and cemented through chemical precipitation. Limestone rocks are also called limolites, named after lime, a sedimentary material with a somewhat thicker grain (up to 0.0025 inch [0.06 mm]). Some rocks composed of volcanic ash have a similar granulation. These rocks are very important in construction.

#### **COMPACTED ASH**

It is possible to find one or more layers of fine-grained pyroclastic material (volcanic ash) in many sedimentary rocks. Rocks formed from larger pyroclasts, which solidified in the air during an eruption before they touched the ground, are rarer. Their origin is igneous, but their formation is sedimentary.

THE REDUCTION IN THE VOLUME **OF CLAY AS IT IS COMPACTED** 

#### TUFF

is rock that is formed from deposits of volcanic ash that has been cemented together. There are several types: crystalline tuff, which is largely composed of igneous glass; lithic tuff, which contains rock fragments; and hybrid tuff, which is formed from fragmented volcanic material combined with some clay.

#### CHALK

Composed of calcite debris of biochemical origin, this mineral originates in the sea near the coast. After being eroded and transported, it accumulates on slopes where it becomes compacted. The chalk we use on blackboards is, in reality, gypsum.

Very fine sediment

#### **A Variety of Sandstones**

Sandstone is rock composed of grains that are mostly between 0.003 and 0.08 inch (0.06 and 2 mm) in size. Sandstones are classified according to their mineral composition, their level of complexity (or geologic history), and the proportion of cementation material they contain. Quartzarenite (which is more than 95 percent quartz), arkose (which is mostly feldspar), red sandstone (which is cemented by iron compounds), and gravwacke belong to this class of rocks.

#### SANDSTONE

is made up of small grains of sand that are here stratified by color and texture. This type of sandstone indicates that an alternating process of sedimentation involving two types of particles has occurred.



#### GRAYWACKE

has a defined proportion of calcium carbonate, guartz, feldspar, and mica. It differs from common sandstone because it contains a higher amount of cementation materials (more than 15 percent), which form its grain matrix. This makes it more compacted.

### **Conglomerates**

Most of the grains that compose these rocks are larger than 0.08 inch (2 mm). In some cases, it is possible to identify with the unaided eye the primary rocks from which a conglomerate is formed. As a result, it is possible to determine the areas where the sediments originated. Accumulations of gravel and cementation material can indicate either slopes in the rocks where the conglomerates formed or the action of fluvial currents. All this information makes it possible to reconstruct the geologic history of a rock.

> MICROPHOTOGRAPH **OF BRECCTA**

COMPACTED


(KAOLINITE) When hydrated it increases in size

CLAY

CLAY

The substance commonly known as clay is an unconsolidated rock, made of hydrated aluminum silicates and typically full of impurities. Kaolin is the name for pure granular clay; it is soft and white and keeps its color even after it has been fired in a kiln. It has scale-shaped microcrystals and generally contains impurities.





#### CONGLOMERATE

Formed by large fragments, they are good examples of sediments that have been compacted after landslides. The irregularity of this specimen's clasts points to a chaotic origin, which could be alluvial in nature or associated with a glacial moraine.

#### BRECCIA

Its grains are thick but with straight angles and edges. This shows that the sediments have not traveled far and that cementation has taken place near the area from which the materials originated.







Europe and Eurasia 140.5 Asia Pacific 40.2

# Common **Metamorphic Rocks**

 he classification of metamorphic rocks is not simple because the same conditions of temperature and pressure do not always produce the same final rock. In the face of this difficulty, these rocks are divided into two large groups, taking into account that some exhibit foliation and others do not. During the transformation process, the density of rock increases, and recrystallization can induce the formation of bigger crystals. This process reorganizes the mineral grains, resulting in laminar or banded textures. Most rocks derive their color from the minerals of which they are composed, but their texture depends on more than just their composition.

SLATE Its black color comes from the carbon in organic matter present in sediments.

#### **Slates and Phyllites**

These foliated rocks recrystallized under moderate pressure and temperature conditions. Slate has very fine grains made of small mica crystals. It is very useful in the production of roof tiles, floor tiles, blackboards, and billiard tables. It almost always is formed through low-grade metamorphism in sediments and, less often, from volcanic ash. Phyllite represents a gradation in metamorphism between slate and schist; it is composed of very fine mica crystals, such as muscovite or chlorite

# **Foliation**

LAMINATED OR STRIPED TEXTURE. **RESULTING FROM THE PRESSURE TO** WHICH THE ROCK WAS SUBJECTED



RAPHY

PHYLLITE Similar to slate, it is notable for its silky luster.



SLATE Because of exfoliation, it tends to break into flat sheets

**GARNETIFEROUS SCHIST** This rock's name comes from its components. Schist determines

its texture and garnet its color

and distinctive features.

MICACEOUS SCHIST Its characteristic coloring is

determined by colorless or

white muscovite crystals.

HORNBLENDE SCHIST It contains some sodium as well as considerable amounts of iron and aluminum

#### Gneiss

Striped rock that usually contains long and granular minerals. The most common types are quartz, potash feldspar, and plagioclase. It can also have smaller amounts of muscovite, biotite, and hornblende. Its characteristic stripes are due to a segregation of light and dark silicates. Gneiss rock, which has a mineral composition similar to that of granite, is formed through sedimentary processes or derived from igneous rocks. However, it can also form through high-grade metamorphism of schists. It is the last rock of the metamorphic sequence.

MAKE IT POSSIBLE TO DETERMINE THE DIRECTION IN WHICH PRESSURE WAS EXERTED ON THE ROCK

### Schist

This rock is more prone to foliation, and it can break off in small sheets. It is more than 20 percent composed of flat, elongated minerals, which normally include mica and amphiboles. For schist to be formed, a more intense metamorphism is needed. The different schistose rocks' names and characteristics depend on the predominant mineral that composes them or on the one that produces exfoliation. Among the most important schistose rocks are mica, hornblende, and talc. Because this type of rock has different layers, it has been used in sculpture.

### compacted because the

quartz grains entwine.

0.04 inch (1 mm)

OR MORE. THE SIZE OF MICA GRAINS IN

SCHIST-LARGE ENOUGH TO SEE WITH

THE UNAIDED EYE.

#### MARBLE

It is highly valued for its texture and color. It is used in sculpture and architecture.

**GNEISS** Heat and pressure can change granite into gneiss

QUARTZITE It is hard and tough: it is

GARNETIFEROUS SCHIST The dark red crystals of

#### Marble and Quartzite

These rocks are compacted and nonfoliated. Marble is a thick-grained crystalline rock, derived from limestone or dolostone Because of its color and toughness, marble is used in the construction of large buildings. Quartzite is a very hard rock, usually made of sandstone rich in quartz, which, under elevated metamorphic conditions, melts like pieces of glass. Quartzite is normally white, but iron oxide can give it a reddish or pinkish tone.



IS THE LEVEL OF HARDNESS OF QUARTZITE.

MARBLE MICROGRAPH Impurities and accessory minerals color the marble

# Incredible Petra

istorians from ancient Rome used to talk about a mysterious city of stone. In 1812 Johann Ludwig Burckhardt of Switzerland rediscovered it. Traces of Neolithic civilizations were found in Petra; however, its foundation in the 4th century BC is attributed to the Nabataeans, a nomadic people. The Nabataeans were merchants and raiders who became prosperous by controlling the spice trade. The city, carved in sandstone, knew times of splendor, but it eventually fell into ruin.

#### **Temples and Tombs**

The only way to reach Petra is by foot through a narrow passage among the rocks. The passage is 1 mile (1.5 km) long and, at some points, less than 3.3 feet (1 m) wide. The Treasury (Khasneh) is the first seen upon entering the city, followed by a Roman amphitheater. The buildings are carved into cliffs, and more than 3,000 old tombs have been excavated. The city also has fortifications.

CHRISTIAN

MOUNT UM AL BIERRA

MOUNT EL KUBHTA

ORIGINAL WALLS

CASTLE

BYZANTINE

3 MILES (5 KM) **Tourist Attracti** The stone buildings were erected at different times

over a period of 1,000 years

TREASURY

AMPHITHEAT

# The Treasury

IT WAS BELIEVED THAT THIS BUILDING HOUSED A PHARAOH'S TREASURE. ITS CUBE-SHAPED INTERIOR HAS SMOOTH WALLS AND IS LINED WITH MORTUARY CHAMBERS.

### A Door Between Worlds

The statue represents the god Serapis, whose cult was established in the 4th century BC in both Greece and Egypt. Serapis is of Greek origin, but obelisks and cubic stones, typical Egyptian monuments, also abound in Petra. For a long time, it was believed that Petra was the biblical town of Edom. Its strategic location made it a transit area for Indians and Africans. The Roman and Byzantine empires had a profound influence: Petra was their gateway to the East. Beginning in the 7th century, though, Nabataean culture began to merge with Islamic culture, and it ultimately disappea

#### HIDDEN IN THE DESERT

Petra is hidden in the mountains 155 miles (250 km) south of Amman, the capital of Jordan, and north of the Red Sea and the Great Rift Valley in Africa.



**On the Rift** ITS CLIFFS **ARE PART OF** THIS FRACTURE; IN THE YEAR 363, IT WAS DAMAGED BY AN EARTHQUAKE.

#### **Uncertain Origins**

Petra's architecture is dominated by Greek, Egyptian, and Roman feature however, their symbiosis with Eastern elements is so great that to this day experts find it difficult to establish Petra's origin and dates of construction. The city's exterior adornments contrast with the interior sobriety of its temples. It contained sumptuous public baths that date from a time of splendor (1st century BC). However, most of Petra's population, which reached a peak of 20,000 inhabitants, lived in adobe houses.



#### **ELEPHANTS** (Interpretation)

Native to Africa or India, elephants were not represented in classic culture. Here, however, they are seen adorning Greek-style capitals. This particular merging of cultures created expressions found nowhere else in the ancient world. Archaeologists else in the ancient world. Archaeologist find it difficult to date the pieces of art found in Petra.

**CORINTHIAN CAPITAL** (Interpr One of the most classic capitals of C along with the Ionic and Dorid



WINGED LIONS (Interpretation) These carvings were located in the temple of Atargatis, goddess of fertility in the Nabataean culture.

### **Carved in Stone**

The construction over sandstone respects and takes advantage of the characteristics of the landscape. To create openings, builders used the cracks and fissures that already existed in the rock. The sandstone in Petra is composed of at east two original types of sediments o different colors. Some people believe they are from different geologic phases, but it is more likely that the original sand was made of different grains.

SANDSTONE A sedimentary rock with medium-sized grains (less than 0.08 inch [2 mm]), with great toughness and hardness. Its mineralogical composition can vary. In the Jordanian desert, it forms cliffs.

# Use of Rocks and Minerals

OUND ALL OVER THE WORLD oal is found in almost all regions f the world, but today the only eposits of commercial importance re located in Europe, Asia, workedia, and the American IN MO AN BL]



uman beings have been extracting coal since ancient times, and mining generally takes place underground because most veins are hundreds of feet down. Human beings have to make incursions into the bowels of the Earth to extract its wealth. The materials extracted from the Earth are the basis of modern civilization, the raw material from which many products people use are made. Unfortunately, the Earth's reserves of coal, oil, and gas are being depleted. For this reason, other sources of energy to replace them are

- **IN DAILY LIFE 78-79**
- MOUNTAINS OF GOLD AND SILVER 80-81
- AN OPEN-AIR MINE 82-83
- **BLINDED BY BRILLIANCE 84-85**

BLACK AS COAL 86-87 BLACK GOLD 88-89 RADIOACTIVE MINERALS 90-91

being sought. One of these alternative sources is nuclear energy. It requires uranium, an element found in certain rocks. •

# In Daily Life

t is impossible to conceive of modern life without the constant use of objects and materials made of rocks and minerals, metallic or nonmetallic. To illustrate this, it is enough simply to consider the elements that make up a car, trace them back to their origins, and consider the processes that shaped them. In some cases, the texture and characteristics of each material can be easily seen. Other materials, especially nonmetals such as coal and sulfur, are less noticeable, but they are a part of the production process as well. This process tends to emphasize and improve the

physical, chemical, and electric characteristics of each material.

### Hydrocarbons, the Source of Energy

The combustion of petroleum derivatives provides energy for propulsion. The combustion pathway begins with the storage of gas in the tank and ends with the expulsion of waste gases through the exhaust pipe. There a catalyst with thousands of cells filters the most toxic gases: carbon monoxide and nitrogen oxide.

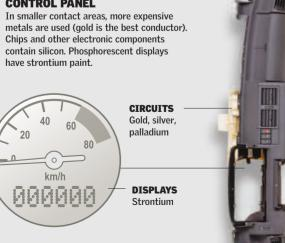


Strong and resistant

#### **Electric Properties: Conductors, Insulators, and Semiconductors**

Metals, which tend to lose electrons, are the soul of electric cables and circuits. Nonmetals (and their polymeric derivatives) hinder the flow of electrons and are used as insulators. Other minerals, such as silicon, have intermediate properties: electronic components are manufactured by adding impurities to modify their properties.

#### **CONTROL PANEL**



steel and magnetite), aluminum, and magnesium. Other metals are used to produce parts that are resistant to torsion (vanadium, cadmium), temperature (cobalt), and corrosion (nickel and zinc). Barium and platinum are used in very specific parts, and other metals are used in BODYWORK smaller amounts in lubricants, fluids, or paints. Aluminum, titanium, magnesium, and steel MORE ALUMINUM IS SPDTNCS **REQUIRED BY VOLUME** Cadmium FOR THE SAME WEIGHT OF STEEL ALUMTNUM Light and durable ENGINE Aluminum Magnesium Iron Cobalt 0.07 Nonmetals pound (0.03 kg)PER CUBIC INCH MAGNESIUM IS THE LOCKS LIGHTEST METAL USED FOR vulcanization of rubber. Covered with zinc INDUSTRIAL PURPOSES DISTRIBUTOR Platinum MIRRORS IGNITION Glass and lead COIL Barium HEADLIGHTS Tungsten WINDOWS STEERING Glass (silica) WHEEL Silicon coating

Metals

The body of a car is made of iron (present in both

#### **ROCKS AND MINERALS 79**

ENGINE BLOCK It sustains the engine and is made of magnetite, an iron ore

SEAT

BACK Glass fibe

SPRINGS Steel



WIRING SYSTEM Copper

> MAGNESIUM Adds flexibility

Silicon and its derivatives (silicone, silica, and silicates such as asbestos) are omnipresent materials in car manufacturing. They appear in crystallized form, such as guartz, and in noncrystallized-or glass-form. Other nonmetals aid in the strengthening of metals-for example, carbon in the production of steel and sulfur in the

**ENGINE JOINTS** Asbestos



SPARK PLUGS Porcelain (kaolin)

WHEELS Titanium is often used in alloys and in the car's finish.

TIRES

Vulcanized

steel mesh

# Mountains of Gold and Silver

rom the decision to exploit an area where valuable minerals are suspected to exist to obtaining these minerals in major amounts, large-scale mining operations require complex work that lasts for years. For instance, the exploitation of Veladero, an open-air gold-and-silver mine located in the province of San Juan in the Argentinean Andes and exploited by the Canadian company Barrick Gold, required more than a decade of research and development before the first ingots were obtained in October 2005. To reach the deposits, roads and housing were built for the workers. The potential environmental impact of the mine was analyzed since explosives had to be used and toxic substances, such as cyanide, were needed for extracting and separating the rock from other metals.

#### **BLUEPRINT OF THE MINE 2 TO 5 YEARS COST: \$547 MILLION**

Once the reserves and costs were analyzed, it was necessary to open the mineral deposit and evaluate the environmental impact of the operation. The infrastructure was then built; it included paths, houses, and river diversions

> **OPEN CUT I** (FEDERICO EDGE)

VELADERO HILL

OPEN CUT II (AMABLE EDGE)

RATHER COM OTHER MINERALS

CRIND

SYSTEM

HERE GOLD IS SEPARATED M THE ROCKS

**EXPLOITATION** 

**2 TO 5 YEARS** 





#### Longitude 70° W 1,158 square miles Total land area (3,000 sq km) Employed builders (peak) 5.000

Gold reserves (1st estimate) 900 tons Estimated life span 17 years

#### **HUGE OPEN-AIR MINE**

Veladero-located in the Argentinean province of San Juan, as shown on the map—required 2,300 tons of metallic structures and consumes 2,520 tons of sodium cyanide per year for extracting gold.



#### PROSPECTING **1 TO 3 YEARS COST: \$10 MILLION**

Prospecting began in 1994. During this phase, the possible existence of a deposit covering a vast area was analyzed. It was necessary to draw maps, conduct studies, make satellite images, and undertake field trips to analyze superficial rocks.

#### NONPRODUCTIVE AREA Areas that do not vield satisfactory mining results

**FEASIBLE AREA** Opened by means of perforations and explosions

SUPERFICIAL ROCKS During prospecting, field samples are collected for analysis.

> STRATA Based on these features, geologic maps of the area are drawn.

ANALYSIS

DIRECT OBSERVATION Geologists visit the area and take rock samples.



WAREHOUSE With capacity to store big vehicles

MACHINERY

#### ENCAMPMENT

Sturdy buildings at 12,470 feet (3,800 m) above sea level

#### ERFORATION OWER

Used to extract rocks located deep within the Earth

164 FEET (50 M)

EXPLORATORY PERFORATION

TNFRAI CONCENTRATION is evaluated by taking samples from deep in the Earth.

# An Open-Air Mine

here are many types of mines. Some are located in the depths of the Earth, and some show their contents at its surface. Bingham Canyon, a copper mine located in Utah, is not only one of the most important open-air mines but also one of the largest excavations in the world. It is so large that it can be seen from space. It has been in operation since 1903, and it has been excavated in the form of terraces, like those used in agriculture. Its activity never stops, continuing even on weekends and holidays. The manner in which copper is extracted involves not only the use of machinery of extraordinary dimensions but also the use of a hydro-metallurgic chemical process called lixiviation, or leaching Thanks to this process it is possible to obtain 99.9 percent of copper in its pure state from a copper concentration of 0.02 ounce per pound (0.56 gram per kg) of raw material.

#### How the Metal Is Extracted

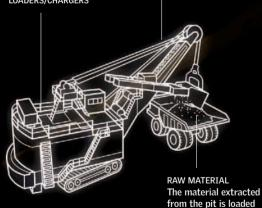
Thousands of pounds of explosives, trucks and shovels as large as a house, and massive grinding machines that can reduce hard rocks to dust are involved in the extraction process. and rock temperatures are raised to 4,500° F (2,500° C). In this way, copper is extracted from one of the largest open-air mines on the planet. The raw material excavated from the terraces in the mine contains oxidized copper minerals. This material is

transported to grinders, which produce rock fragments 1.5 inche (4 cm) in diameter. These materials are placed in a pile that is treated with a solution of water and sulfuric acid. This process is called lixiviation, or leaching. Lixiviation is a hydro-metallurgic treatment that makes it possible to obtain copper present in the oxidized minerals. The treated material begins the process of sulfatation of copper contained in the oxidized minerals.

#### TRANSMISSION PULLEYS

on a mobile grinder

LOADERS/CHARGERS



#### LIXIVIATION

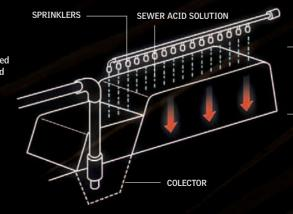
The hydro-metallurgic process that makes it possible to obtain copper from the oxidized minerals by applying a solution of sulfuric acid and water. Oxidized minerals are sensitive to attack by acid solutions.

#### HOW MATERIAL IS OBTAINED

The process begins with rock perforation and blasting. The rock is removed from the pit and loaded by large shovels onto trucks. Then it is unloaded onto a mobile grinder. The ground rock is removed from the mine on conveyor belts and then sprayed with a solution of water and sulfuric acid.

# COPPER CONCENTRATION

**IN THE RAW MATERIAL** 



WATER BASIN The phreatic layer, the closest aguifer to the surface below the water table, emerges at the bottom and forms a wat basin with a peculiar colo cause of the copper salts

The roads are well built, and they can vithstand loads of up to 1,765 cubic eet (50 cu m) of rock on only one truck.

#### ARRANGEMENT OF THE STACK

When on the conveyor belts, the material is taken to a place where it will form a lixiviation pile or stack, and a trickle irrigation system is installed on top of this pile. Sprinklers cover the entire exposed area. The material will spend 45 days here.

6 ounces/ gallon (45 g/l)

**OF COPPER IN THE SOLUTION** AT THE END OF THE LIXIVIATION PROCESS

26 FEET

(8 M)

### **COPPER RECOVERY**

The resulting copper solution is collected in conduits and then undergoes a process of electrolytic refining. During this process, electricity passes between two copper plates suspended in the solution; copper from the solution adheres to the sheets as it is separated through electrolysis

COPPER IN A PURE STATE

COPPER SHEFTS

ELECTROLYTIC POOL

TERRACES BOTTOM OF THE MINE



of the pit ber of em

BINGHAN CANYON UNITED STATES atitude 40° 32 ongitude 112

2.5 miles (4 km) 2,300 feet (70 1903 2013 1,700

#### TERRACING OF THI RFACE

use it is ex iral terraces. The ines can move ea over the terraces, collectin the extracted material

MAXIMUM PHREATIC LEVEL

2.5 MILES (4 KM)

🔰 (0.7 KM)

#### FORMATION OF THE MINE

Surface mines take the shape of large terraced pits, which grow ever deeper and wider. Viewed from above, an enormous spiraling hollow can be seen. This is a relatively inexpensive and simple method to extract high-purity materials.

# Blinded by Brilliance

he discovery of gold in the Sacramento River in California in the mid-19th century started one of the largest migrations of its time. Fortune hunters came from the Americas as well as from Asia, but few were able to achieve their goal of striking it rich. Each year, obtaining gold required a larger investment of time and equipment, and equipment suppliers were the ones who ultimately earned the highest profits. Gold was the key force in settling California, now the wealthiest state in the United States. At its peak, immigration overwhelmed the state's social and municipal services as up to 30 houses were being built each day.

FLOW OF IMMIGRANTS

In 1848. California had a population of 14,000. However, within four years and with the gold fever at its peak, the population rose to 223.856.

CHANNEL FI

RIVER

From the United States

30,000

nrough Mex 15,000

By Boat

40.000

ARTIFICIAL CANAL

ENCAMPMENTS Bad living conditions led to the death of

many workers: many were also killed by epidemics and illnesses.

WASHED

PARTICLES

PAN

WASHING CONTAINERS

> **BY HAND** Resources and tools were

1848

#### scarce. Almost everything was done by hand.



On the morning of January 24, while James Marshall was building a sawmill for his employer John Sutter, he discovered gold on the banks of the Sacramento River. This irrevocably changed the history of California.

0 WAS THE PRICE OF A PLOT OF LAND; 18 MONTHS LATER, IT WAS PRICED AT \$45,000.

CHINESE

PARTICLES

BEING WASHE

Chinese immigrants,

prospect of wealth,

constituted most of

attracted by the

the labor force.

DRAGGING

Mules dragged large stones, used to break other quartz stones,

thus releasing the gold within

The swirling movement of the pan allowed for the separation of sediments, and the gold could be identified by a difference in weight.

> 1850 California became the 31st state of the Union. Slavery was abolished because of the large influx of immigrants and the fear that it would reduce workers' salaries. However, the Fugitive Slave Act was sanctioned by the state. According to this law, every fugitive slave that entered California had to be returned to his or her owner.

#### HOPPER


The gravel was placed in the hopper and the deposited material was moved with a lever. When water was added, the dirt could be carried away, leaving the gold at the barrier since the density of gold is greater than that of water.



#### **DRY RIVER** In 1853, \$3 million was invested to change the course of the Yuba River, which merged with the Sacramento River. The water of the new canal was used to wash the gold.



**ROCKS AND MINERALS 85** 



1852

When the surface gold was exhausted, more complex technology was required to extract it from the ground. Hydraulic mining, which used water jets, was a technique used for this purpose. Miners then became employees, enduring long workdays

1,635


**OF EXPLOITATION IS CARRIED OUT UNDERGROUND.** 

**MAIN PRODUCERS** Year 2003. In millions of tons

China

# Black as Coal

n gallery or subterranean mines people must enter the bowels of the Earth to be able to extract the planet's mineral wealth. Some mines for extracting coal—the legendary driving force of the Industrial Revolution—are a clear example of this type of exploitation. Although these mines imply higher costs and labor risks, they have a lower environmental impact.



CARGO ELEVATOR

mining. A machine extracts the coal mechanically.

Mobile

Arm

**Coal Vein** 

**PERFORATION** A vertical shaft is perforated, allowing access to the coal vein.

### 1.8 tons


**IS THE AMOUNT OF COAL THE PERFORATOR** EXTRACTS IN AN HOUR.

#### 5,000 feet (1.52 km)THE SHAFTS CAN REACH THIS DEPTH.

TRANSPORTER BELT

#### **Black Gold** 0 EXTRACTION TRANSPORTATION REFINING FRACTIONAL DISTILLATION If the well is productive, Tankers transport The components of • the drilling towers are crude oil to the crude oil are Distillation removed and extraction refinery, where separated, making Column ecause of its economic importance as a source of energy, petroleum, or systems are installed. various products can use of the fact that oil, is called black gold. Searching for it requires large amounts of money be derived from it. each component Crude NATURAL WAYS TO boils at a different Oil and years of investigation and exploration, all with no guarantees. Once temperature. PUMP PETROLEUM By January 2005 discovered, petroleum extraction entails the use of expensive machinery, which The driving Refining is carried out by means of two force is the 25% includes everything from oil pumps to refineries that convert oil into many gas dissolved main processes: in a petroleum fractional distillation derivative products. The oil trade is one of the most lucrative businesses of the world's deposit. and cracking. merchant fleet worldwide, and a change in its price can affect national economies and put The gas was used to accumulated whole countries on guard. Petroleum is a nonrenewable source of energy. transport oil. There Crude-Oil in the deposit were 11,356 tankers. Deposit pushes the petroleum outward TANKER Drillin Later as water is pumped in, How Petroleum Is Obtained String it accumulates This pipe will underneath EXPLORATION SEARCH റ be lowered into the petroleum Indirect methods are used Once a deposit is detected, and pushes it the ground. the soil is drilled to verify upward. to detect the presence of hydrocarbons. However, the that there is petroleum information obtained is not with economic potential. conclusive. Pipe for SEISMIC TRUCK **Delivering Drill Mud** Cargo space divide These machines are located at different points within into com the research area. Electric Motors Pool for Recovering Dril CONTINENTAL CRUST EXPLORATORY WELL DRILLIN DRILL BI Waves penetrate the Detail of the Drill Bit layers of the DRILL MUD Earth's crust and bounce flows down back to the through the surface when pipe and exits LUTITE CAUTION the type of through the Once oil is detected, drill orifices. rock they pass ced Wav the drilling proceeds 77% through Geophones As the mud more slowly, and GAS changes register these rises, it carries valves are closed to **OF ALL PETROLEUM** waves. A rock that prevent the oil from PRODUCED IS reveals which seismic section PETROLEUM gushing to the surface EXTRACTED FROM is generated strata have under high pressure UNDERGROUND been perforated based on the WATER DEPOSITS. data obtained.

#### **ROCKS AND MINERALS 89**



# **Radioactive Minerals**

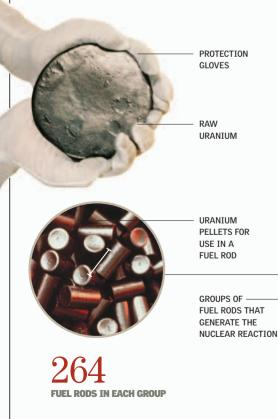
ranium and plutonium were used for the first time—for military purposes—in the 1940s. Once World War II ended, nuclear reactors and their fuels began to be used as sources of energy. To process these minerals, nuclear plants are necessary. They must be built following many safety guidelines, since nuclear energy is considered to be very risky. Accidents like the one in Chernobyl and, more recently, in Tokaimura, Japan, are clear examples of what can happen when control of this form of energy is lost. These images show the structure and heart of a nuclear reactor, the way uranium is processed, and the peaceful uses of this type of energy.

#### **Pressure Vessel**

The nuclear reactor is inserted into a vessel formed by steel that is approximately 1.6 feet (0.5 m) thick. The fuel, which is encapsulated in zirconium alloy sheaths, is located inside the hollow space of the vessel. This design helps to meet one of the first goals in nuclear safety: to prevent radioactive products from leaking into the surrounding environment.

#### **URANIUM HANDLING**

Uranium 235 is the only isotope that is found in a natural state, easily fissionable. For this reason, it is the main fuel used in nuclear power plants. Even though it is rare to find it in the Earth's crust, it can be found in enriching deposits in watercourse beds.



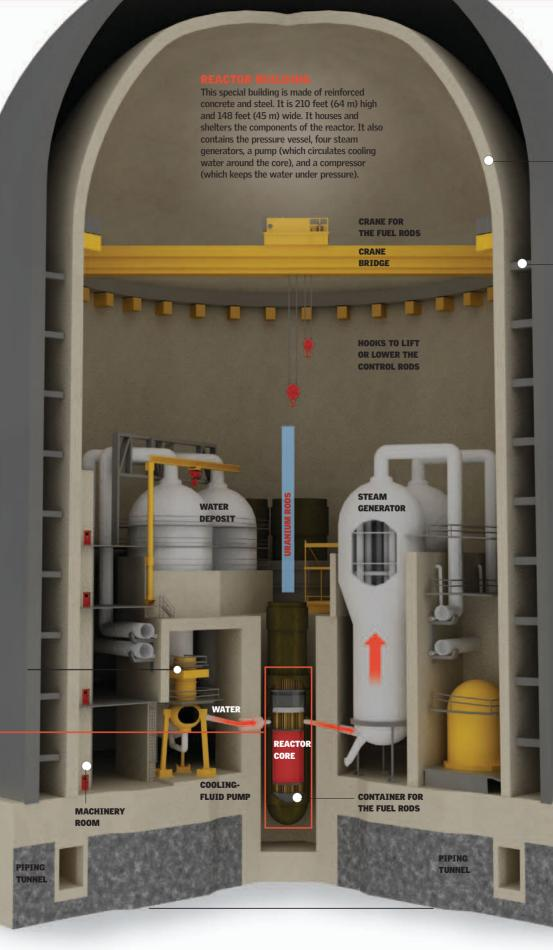
#### THE NUCLEUS OF THE REACTOR

is in the lower part of the safety vessel, in which there are about 200 groups of fuel sheaths sized 0.4 inch (1 cm) in diameter and 13 feet (4 m) in height.

 $572^{\circ}_{(300^{\circ}\text{ C})}\mathrm{F}$ 

THE WATER PELLET





#### Carbon 14

is a method for dating organic fossil samples based on the exponential decay law of radioactive isotopes. After a living organism has been dead for 5,730 years, the amount of <sup>14</sup>C present in its body has decreased by half. Thus, when the amount of latent <sup>14</sup>C is measured in organic materials, it is possible to calculate the amount remaining in the material and, therefore, to calculate when the organism died.

### 50,000 years

REINFORCED CONCRETE WALL

STEEL STRUCTURE

REINFORCED CONCRETE WALL

CUB

#### **USE OF URANIUM IN MEDICINE**

The application of nuclear energy helps with the diagnosis and treatment of diseases such as cancer. It can detect alterations long before symptoms develop clinically, which allows for more effective early treatment.

THYROID TAKES IN 99MTC-PERTECNETATE

THYROID SCINTILLOGRAPHY USING POSITRON EMISSION TOMOGRAPHY

#### **SAFETY SUIT**

To handle radioactive material, such as spent fuel bars, workers must wear a special suit because of the high levels of radiation.

THE SUIT IS HERMETIC. IT – MUST ISOLATE THE WORKER FROM THE OUTSIDE.

THE WORKER CARRIES AN OXYGEN TANK. A --HOSE IS CONNECTED TO THE TANK SO THE WORKER CAN BREATHE.

THE HANDS MUST BE PROTECTED WITH INSULATING GLOVES.



Humar Scale

# Glossary

#### Alkalines

Minerals that have a high content of potassium, sodium, lithium, rubidium, and calcium.

#### Amorphous

Mineral with fractured surfaces instead of crystalline faces. Noncrystalline.

#### Anticline

A fold of sedimentary strata sloping upwards like an arch.

#### Asthenosphere

Laver inside the Earth, below the lithosphere. It is part of the upper mantle and is composed of easily deformable rock.

#### Atom

The smallest unit of matter.

#### Bacteria

Microscopic and unicellular life-form found in air, water, plants, animals, and on the Earth's crust.

#### Batholith

Great mass (larger than 60 square miles [100 sq km] of surface) of intrusive igneous rocks.

#### **Bravais** Lattices

Three-dimensional crystal systems, based on certain mathematical principles, that represent the 14 types of cell units.

#### Butte

Hill with a flat top and sloping sides, found in areas that have undergone intense erosion.

#### Canyon

Deep, narrow valley formed by fluvial erosion.

#### Carat

Unit of weight used in jewelry, variable in time and place, equivalent to 0.007 ounce (0.2 g).

#### Cave

Subterranean cavity formed through the chemical action of water on soluble, generally calcareous, ground,

#### Cementation

Process by which sediment both loses porosity and is lithified through the chemical precipitation of material in the spaces between the grains.

#### **Cementation Zone**

Place where lithification occurs. Water infiltrates the area, fills up the spaces between the grains of sediment, and transforms loose sediment into a solid mass.

#### Chasm, or Rift

Wide valley formed as a consequence of the extension of the crust at the boundaries of diverging tectonic plates.

#### Chemical Compound

Substance formed by more than one element.

#### **Chemical Element**

Substance that contains only one type of atom.

### Clav

Fine-grained sediments formed by the chemical decomposition of some rocks. It is malleable when wet and hardens as it dries

#### Coal

Combustible black rock of organic origin. It is produced through the decomposition of plant materials that accumulate in swamps or shallow marine waters.

#### Concretion

Hard mass of mineral material that usually holds a fossil inside.

#### **Contact Metamorphism**

Large-scale transformation of a rock into another type of rock. This happens mostly as a consequence of a sudden temperature increase.

### **Convection Currents**

Moving pathways of material that occur inside the mantle as a consequence of the transfer of heat coming from the Earth's core. The hottest zones of the mantle rise, and the coldest ones sink. These movements are probably responsible for the movement of tectonic plates.

#### Crack

Fissure or cavity in the rock that results from tension. It can be completely or partially filled with minerals.

#### Crust

External layer of the Earth. There are two types of crust: continental crust forms large terrestrial masses, and oceanic crust forms the bottoms of the oceans.

#### Crystal

Organized, regular, and periodically repeated arrangement of atoms.

#### Crystalline System

It includes all crystals that can be related to the same set of symmetric elements.

#### Density

Amount of mass of a mineral per unit of volume.

#### Deposit

A natural accumulation of a rock or mineral. If it is located at the site where it formed, the

deposit is called primary. Otherwise, it is called secondary.

#### Diatomite

Light, porous rock. It has a light color, and it is consolidated. Composed exclusively (or almost) of diatoms.

#### Dolostone

Carbonated sedimentary rock that contains at least 50 percent or more carbonate, of which at least half appears as dolomite.

#### Earthquake

The sudden and violent release of energy and vibrations in the Earth that generally occurs along the edges of tectonic plates.

### Elasticity

Tendency of a mineral to recover its shape after being subjected to flexion or torsion.

#### Era

Division of time in the Earth's history. Geologists divide eras into periods.

#### Erosion

Removal and transport of sediment through the action of water, ice, and wind,

### Evaporation

Process through which a liquid becomes gas without boiling.

### Exfoliation

The tendency for certain minerals to fracture along regular planes within their crystalline structure.

#### Fault

Fracture involving the shifting of one rock mass with respect to another.

#### Flexibility

Ability of minerals to bend without fracturing.

#### Fluorescence

Property of some minerals that enables them to emit a certain level of light when exposed to ultraviolet rays. The fluorescent properties present in a metal can make it look as if it were truly fluorescent.

### Fold

Bending and deformation of rock strata due to the compression caused by the movements of tectonic plates.

#### Fossil

Any trace of an old life-form. It can be the petrified remains of an organism or an impression of an organism left in rock.

### Fossil Fuel

Fuel formed from the partially decomposed remains of deceased organisms. These mixtures of organic compounds are extracted from the subsoil with the goal of producing energy through combustion. They are coal, oil, and natural gas.

### Fracture

can be conchoidal, hooked, smooth, or earthy.

#### Gem

Mineral or other natural material that is valued for its beauty and rarity. It can be polished and cut to produce iewels.

#### Geode

Spherical, rocky cavity covered with wellformed crystals.

### Geology

Study of the Earth, its shape, and its composition.

Break of a mineral along an irregular surface. It

Rocks, minerals, and fossils offer information that helps us reconstruct the history of the planet.

#### Glacier

A large mass of ice formed through the accumulation of recrystallized and compacted snow occurring either on a mountain or over a large area on a landmass. Ice moves slowly and both excavates rock and carries debris.

#### Granite

Intrusive igneous rock composed mainly of guartz and feldspar. It can be polished and used in decoration.

#### Habit

External aspect of a crystal that reflects its predominant shape.

#### Hardness

Resistance offered by a mineral to scratching and abrasion. One mineral is said to be harder than another if the former can scratch the latter.

### Hot Spot

Place within a tectonic plate where active volcanoes form.

#### Hvdrothermal

Process involving the physical and chemical transformations suffered by rocks or minerals through the action of hot fluids (water and gases) associated with a magma body.

### Igneous Rocks

Rocks formed directly from the cooling of magma. If they solidify inside the crust, they are said to be plutonic (or intrusive); if they solidify on the surface, they are said to be volcanic (or extrusive).

### Impermeable Rock

Rock through which liquids cannot be filtered.

#### Intrusion

A large mass of rock that forms in empty spaces underground when magma infiltrates strata cools and solidifies

#### Jade

White or green metamorphic rock formed by a compact and tenacious filter of very fine needles of tremolite. It is a rare rock used in art objects.

#### Karst Cycle

Formation cycle of caves that lasts a total of about one million years.

#### **Kimberlite**

Type of rock usually associated with diamonds and other minerals coming from the depths of the Earth.

#### Lava

Magma expelled on the surface of the Earth.

#### Limestone

Rock containing at least 50% calcite. It can also have dolomite, aragonite, and siderite.

#### Lithosphere

Exterior, rigid layer of the Earth formed by the crust and upper mantle.

#### Lode

Sub-superficial rock intrusion of tabular-shaped rock.

#### Luster

Level of light reflection on the surface of a crystal.

#### Magma

Hot, rocky material from the crust and upper mantle in liquid state that forms crystals as it cools. When magma is expelled at the Earth's surface, it is called lava.

#### Magmatic Rock

Rock that forms when magma cools off and solidifies. Magmatic intrusive rocks solidify underground, while the extrusive ones solidify on the surface.

#### Magnetism

Property of some minerals that allows them to be attracted by a magnet and to change the direction of a compass needle.

#### Malleability

Mechanical property of a mineral that makes it possible for the mineral to be molded and formed into a sheet through repeated blows without breaking.

#### Mantle

The laver between the crust and external core. It includes the upper mantle and lower mantle.

#### Marble

Metamorphosed limestone rock composed of compacted calcite and dolomite. It can be polished.

#### Massive

One of the possible habits of a consistent mineral that refers to the tendency for certain crystals to intertwine and form a solid mass rather than independent crystals.

#### Metal

Any element that shines, conducts electricity, and is malleable.

### Metamorphic Rock

Type of rock resulting from the application of high pressure and temperature on igneous and sedimentary rocks.

#### Mineral

Inorganic solid of natural origin that has an organized atomic structure.

#### Mohs Scale

A tool designed to test the hardness of a given mineral by comparing it to 10 known minerals. from the softest to the hardest. Each mineral can be scratched by those following it.

#### Molecule

Chemical compound formed when one or several types of atoms are joined together.

### Native Element

An element that occurs in nature that is not combined with other elements. Sulfur and gold are examples of native elements.

#### Oceanic Trench

Narrow and deep submarine depression formed when the oceanic crust of one tectonic plate moves beneath another.

#### **Ornamental Stone**

It is not a precious stone, but it can be used in iewelry or for other ornamental purposes.

#### Outcrop

Part of a rock formation devoid of vegetation or soil that stands out from the Earth's surface.

#### **Oxidation Zone**

Deposit of minerals with oxidizing properties. formed through the effect of meteorization or weathering.

#### Petrifaction

Cell-by-cell replacement of organic matter, such as bones or wood, with minerals of the surrounding solutions.

#### Piezoelectric

Property that some minerals have to produce a difference in potential when subjected to compression, traction, or torsion.

#### Placer

Mineral concentrations as deposits of placer during time lapses that vary from a few decades up to millions of years.

#### Pyroelectric

Property that some nonconductor minerals have to create difference in power transmissions from differences in temperature.

#### Quartzite

Metamorphic rock formed by the consolidation of guartz sandstone. It is extremely hard. Quartzite can also be a sedimentary rock, which is sandstone with a very high content of quartz; it is very hard and it has light color.

#### **Regional Metamorphism**

Metamorphism occurring in rock over large areas.

#### Rock

Natural aggregate of one or more minerals (sometimes including noncrystalline substances) that constitute an independent geologic unit.

### Sedimentary Rock

Rock that forms through accumulation of sediments that, when subjected to physical and chemical processes, result in a compacted and consolidated material. Sediment can form on river banks, at the bottom of precipices, in valleys, lakes, and seas. Sedimentary rock accumulates in successive layers, or strata.

### Sediments

Rock fragments or remains of plants or animals deposited at the bottom of rivers, lakes, or oceans by water, wind, or ice.

#### Seismic Waves

Elastic waves that travel through the Earth after an earthquake. They can also be produced artificially through explosions.

#### Silicates

They make up about 95 percent of the Earth's crust. Their tetrahedral structure, with one silicon and four oxygen ions, creates different types of configurations through the union of the ions. According to their composition, members of this mineral group are differentiated into light and dark.

#### Slate

Bluish black, fine-grained metamorphic rock. It can be easily divided into sheets.

#### Solution

Mixture of two or more chemical substances. It can be liquid, solid, or gaseous.

### Stalactite

Internal structure of a cave. It is conical and hangs from the cave ceiling.

### Stalagmite

Internal structure of a cave. It is conical and rises from the cave floor.

#### Streak

Characteristic color of the fine dust obtained from a mineral by rubbing it over an unglazed porcelain plate.

#### Streak Test

A test that involves rubbing a mineral against an unglazed white porcelain sheet to obtain dust. The color of the dust left on the tile can help identify the mineral.

#### Symmetry Axes

Symmetry element that enables the repetition of crystalline faces to form different shapes.

### Syncline

younger rocks are located at the center of the concave.

Concave fold of sedimentary rock strata. The

#### Talus Slope

Accumulation of fragments resulting from the mechanical weathering of rocks. The sediment deposit forms more or less in situ as the result of the transport of materials through gravity over a small distance.

#### **Tectonic Elevation**

Rising of rocks as a consequence of the movements of tectonic plates.

#### **Tectonic Plates**

Rigid fragments of the lithosphere that move on the asthenosphere.

#### Tenacity

The level of toughness that a mineral offers to fracture, deformation, crushing, bending, or pulverization.

#### Transparent

It is said that a mineral is clear when light goes through it without weakening. When only some light passes through, the mineral is called translucent. If no light passes through, it is called opaque.

#### Vein

Fracture that cuts through rocks and is filled by some mineral.

### Volcanic Outcropping

Isolated pile of hard magmatic rocks that remain after the disappearance of the rest of the volcano due to erosion.

### Weathering

The breaking down of a material by sustained physical or chemical processes.

# Index

## А

abrasion platform, 49 agate, 23 crystallizing pattern, 43 Alexander the Great, Valley of Diamonds, 35 allochromatic mineral, 22 Allosaurus, 10 alloy, 39 Alps, formation, 10 aluminum, 79 amethyst, 22 color, 33 ammonia, covalent bond, 28 ammonite. extinction. 10 Andes mountain range, formation, 11 angiosperm, 10 anhvdrite, 39 anion, 28 anthracite, 71 apatite, 38 hardness, 24 Appalachian Mountains, formation, 9 aragonite, chemical crystallization, 21 Argentina, Veladero mine, 80-81 arkose (sandstone), 69 ash cone, 43 Asscher, Joseph, 35 asthenosphere (Earth's mantle), 11 atom. crystalline structures, 28, 29 augite, 36 aureole, 55 Australia, Uluru-Kata Tjuta National Park, 58-59 automobile: See car Ayers, Henry, 59 Ayers Rock (Australia): See Uluru-Kata Tjuta National Park

### К

Baltica, Ural Mountains formation, 9

basalt. 43 eruptions, 9 formation, 12, 65 batholith, 16, 42, 43 Yosemite National Park, 44 bauxite, 38 beach, formation, 49 bedrock, 57 Bering Strait, modern humans, 11 Bingham Canyon (Utah, United States), 82-83 biotite, 37 birefringent mineral, 23 bismuth, 20 Black Stone of the Ka'bah (Mecca, Saudi Arabia), 59 blackboard chalk, 68 Borena (ethnic group), 27 Bowen's reaction series, 43 Bravais, Auguste, 30 Bravais lattices, 30 brazilianite, crystalline system, 30 breccia, 69 Bridal Veil Falls (Yosemite National Park. United States), 45 Burkhardt, Jean L., 74

barvtine, 39

calcite, 66 chemical crystallization, 21 hardness, 24 calcium sulfate. 39 caldera, 43 Caledonian range, 9 California (United States), gold rush, 84-85 Cambrian explosion, 9 Cambrian Period, 9 Cango Caves (South Africa), 50-51 canyon Bingham Canyon, 82-83 formation, 46, 51

Carboniferous Period. 9 carbonization, 70 cascades. 45 cataclasite, formation, 54 Cathedral Rocks (Yosemite National Park, United States), 45 cation, 28 cave, 50-51 Australian Aborigine paintings, 59 formation, 49 Neversink Pit, 40-41 cementation (sedimentary rock), 49, 69 Cenozoic Era, 10-11 Central Rocky Mountains (United States), formation, 10 chalcopyrite, 38 **chalk**, 68 chemical element, 8, 16, 20 chemical weathering process, 15 Chicxulub (Mexico), meteor impact, 10 Chile, Torres del Paine National Park, 16-17 citrine, 22 clast. detrital rocks. 68 clay kaoline, 68 lutite, 68 structure, 36 cliff, formation, 49 coal deposits, 71, 77 formation, 70-71 mining, 76-77, 86-87 coastal drift. 4 coastal plain, 49 color mineral, 22: See also streak color rock, 63 column (cave structure), 50 compaction (sedimentary rock), 49 compound mineral, 20

Grand Canvon, 52-53, 66

carbon, mineral structure, 21

carbon-14 dating, 53, 91

car. elements. 78-79

carbonate. 39

conglomerate (sedimentary rock), 69 contact metamorphism, 55 See also metamorphism copper, 38 mining, 82-83 coquina, 66 coral reef, 66-67 Corkscrew Canyon (Arizona, United States), 6-7.14-15 corundum, hardness, 25 covalent bond. 28 Cretaceous Period, 10 crystal atomic model, 29 Bravais lattices, 30 characterization, 30 crystallographic axes, 31 crystallographic chemistry, 28 formation, 63 internal network. 29 precious stones, 32 crystalline network, categorization, 30 crystalline system, 30-31 crystallization system, 21 crystallographic axis, 31 crystallographic chemistry, 28 crystallography, 28 cubic crystalline system, 30 Cullinan diamond, 35

Dallol volcano (Ethiopia), 18-19, 26-27 deflation, geologic processes, 46 delta, formation, 48 dendrite, 38 density (mineral), 25 desert. 46 desertic soil, 56 detrital rock, 68-69 **Devonian Period**, 9 diamond, 19, 32-33

cuts, 33 hardness, 21, 25 history, 34-35 structure, 21, 30, 33 dike, 42, 43, 65 dinosaur, mass extinctions dolomite, 66 dune, erosion, 46 dynamic metamorphism, See also metamorphism

Earth history, 4-5, 8-9 layers, 11 earthquake, causes, 13 Earth's core. 9, 11, 42 Earth's crust, 8, 11, 42 Earth's mantle, 11, 42 earthworm, humus produc Ediacaran fauna, 8 effusive rock, formation, 1 Egyptian iconography, 75 El Capitan (Yosemite Natio States), 44 electric current, 25 element, chemical, 8, 16, 2 emerald, color, 32 Eocene Epoch, 10 eolian process (erosion), 14 erosion, 14, 46 rock formation: See sed soil formation, 57 erratics, glaciers, 47 estuary, 49 Ethiopia Borena ethnic group, 27 Dallol volcano, 18-19, 26 volcanic cave house, 4-5 exfoliation, 24, 63 exotic mineral, quartz color, 22

5, 10	extended cave system, 50 Externsteine rock formation (Germany), 58 extinction: <i>See</i> mass extinction extrusive rock (volcanic rock), 65 formation, 12, 42, 43 rock cycle, 57
54 n	F
ction, 57 2 onal Park, United 20	fault (rock fracture), 13 feldspar, 17 fissure, granite rock, 45 flowering plant, Cretaceous Period, 10 fluorite, 39 hardness, 24 foliation, 72 fool's gold: See pyrite fossil Cambrian explosion, 9 dating, 53, 91 formation, 53 hominid, 11 succession, 52, 53 fractional distillation, 89 fracture, 13, 24, 63 temperature effects, 15 Fugitive Slave Law, 84 fusion (rock), 55
4 limentary rock	G
7 6-27 5	gabbro (rock), 64 galena, structure, 21 garnet, color, 33 garnetiferous schist, 72-73 gas: <i>See</i> petroleum gem (precious stone), 18-19, 32-33

geode, 60, 61

geologic process: See erosion; weathering

geologic time scale, 8-11 rock layers, 53 geology, branches, 16 Germany, Externsteine rock formation, 58 Giant's Causeway (Northern Ireland), 65 glacial cirgue, 47 glaciation Precambrian Period, 8 Quaternary Period, 11 glacier, 44, 47, 56 glass, atomic model, 29 qneiss, 72 formation, 9, 55 metamorphism, 73 gold gold rush, 84-85 metals, 20 mining, 80-81 Gondwana (continent), 9 grain (rock), 63 Grand Canyon (United States), 52-53, 66 granite, 12, 17, 42, 44, 45, 64 granodiorite, 64 graphite chemical crystallization, 21 hardness, 21 use. 19 Yosemite National Park, 44-45 graywacke, 69 Great Koh-I-Noor diamond, 34 Great Star of Africa diamond, 35 Greece, ancient, architecture in Petra, 75 gypsum, 39 hardness, 24 use, 19



Hadean Era, 8 Half Dome (Yosemite National Park, United States), 45 halide, 39

# Mohs scale, 21, 24

halite: See salt

hardness (mineral)

diamond, 21

graphite, 21

quartzite, 73

Holocene Epoch, 11

Hope Diamond, 35

humus, 57

hornblende schist, 72

hydraulic mining, 85

hydrocarbon, 78

hydroxide, 38

hexagonal crystalline system, 30

Himalayas (Asia), formation, 10

hopper (mining equipment), 85

hornito (salt formation), 26, 27

hydrologic process, erosion, 14

idiochromatic mineral. 22

immigrant labor, gold mining, 84

intrusive rock (plutonic rock), 64

India, diamond history, 34, 35

internal geodynamics, 12

formation, 12, 42

rock cycle, 57

ionic bond, 28

isomorphism, 21

iron. 79

igneous rock, 64-65

rock cycle, 57

inselberg, 46

formation, 42-43

human being, emergence, 11

hematite, 23

Jurassic Period, 10 kaoline. 68 See also clay kaolinite, 36 karst cycle, 50 Kilauea Crater (Hawaii, United States), 12-13 Kimberley mine, 32 Koh-I-Noor diamond, Great, 34

J\_K

ioint (rock fracture), 13

Jordan, Petra, 74-75

labradorite. 31 laccolith, 43 laterite soil. 56 lava. 43 leaching (lixiviation), 82 lignite, 71 limestone, 68 Externsteine formation, 58 formation. 66 karst cycle, 50 Neversink Pit, 40-41 stalactite formation, 51 limolite: See limestone limonite, 38 lithosphere, 11 lixiviation (leaching), 82 luminescence, 23 luster. 23 pearl, 67 lutite, 68

### М

magma, rock formation, 42, 43 See also igneous rock; volcanic rock magmatism, 12 magnesite, structure, 21 magnesium, 78, 79 magnetite, 38 malachite, 22, 39 mammal, Cenozoic Era, 10-11 mammoth, 11, 91 marble, 73 colors, 63 marcasite, chemical crystallization, 21 mass extinction Cretaceous Period, 10 Permian Period, 9 Mauna Loa volcano (Hawaii, United States), 12-13 McLean, Evelyn Walsh, 35 Mecca (Saudi Arabia), Black Stone of the Ka'bah. 59 mechanical weathering process, 15 Mesozoic Era, 10 metal car parts, 78-79 luster, 23 native minerals, 21, 22 metamorphic rock, 12 classification, 72 rock cycle, 57 metamorphism, 12, 54-55 meteor, Yucatán Peninsula, 10 Mexico, Yucatán Peninsula meteor, 10 **mica**, 17 micaceous schist, 72 mineral, 18-39 chemical perspective, 17 classification, 20-23 optical property, 22-23 physical properties, 24-25 radioactive, 90-91 sources, 5 structure, 21

#### mineralization process, Dallol volcano, 26 minina

coal, 76-77, 86-87 copper, 82-83 gold, 80-81, 84-85 hydraulic, 85 open-air mine, 82-83 silver, 80-81 types, 82 Miocene Epoch, 11 Mohs, Friedrich, 24 Mohs scale of hardness. 24-25 diamonds, 21 graphite, 21 monoclinic crystalline system, 30 monorefringent mineral, 23 moraine, 47 mother-of-pearl, 67 mountain formation, 9, 10, 11, 13 See also specific names, for example Sierra Nevada range Mountain of Light (diamond): See Great Koh-I-Noor diamond mylonite, formation, 54

Nabataean people, Petra, 74-75 native mineral. 20 Neversink Pit (Alabama, United States), 40-41 nonmetal mineral, 20, 38 car parts, 79 luster, 23 nonsilicate mineral, 38-39 Northern Ireland, Giant's Causeway, 65 nuclear energy, 77, 90-91 nuclear reactor, 90-91

obsidian. 43. 65 ocean first, 8 marine sediments, 66-67 Oligocene Epoch, 11 olivine, 36 opal. 32 open-air mine, 82-83 optical property (mineral), 22-23 **Ordovician Period**, 9 organic rock, 61, 70 original horizontality principle, 53 orogeny, 9 orthoclase, hardness, 25 oxide, 38

Paleocene Epoch, 10 Paleozoic Era. 9 calcareous formations, 66 Pangea (continent), 9 Panotia (supercontinent), 9 Patagonia, formation, 11 pearl, formation, 67 peat bog, coal formation, 70 pegmatite, 65 peridotite, 64 permafrost, 56 Permian Period, 9 Petra (Jordan), 74-75 petrographic microscope, 22 petroleum (gas) combustion, 78 formation and reserves, 70-71 production process, 88-89 phosphate, 38 phraetic layer, mining, 83 phyllite, formation, 54, 72

piezoelectricity, 25 Pleistocene Epoch, 11 Pliocene Epoch. 11 plutonic rock (intrusive rock), 64 formation, 12, 42 rock cycle, 57 polymorphism, 21 porphyritic rock, 65 positron emission tomography, 91 Precambrian Period, 8 precious stone, colors, 32-33 See also specific types, for example diamond pressure, effect on rock structure, 55 prism, 30 Giant's Causeway, 65 Proterozoic Era, 8 pumice, 65 pyrite (fool's gold) chemical crystallization, 21 structure, 39 pyroclastic material: See volcanic ash pyroelectricity, 25 Quaternary Period, 11 quartz agate, 23 color, 22 composition, 17 hardness, 25 structure, 37 quartzite, 73

## R

radioactive mineral, 90-91 ranker (soil type), 56 rapids, 48 refining, petroleum, 89 refraction, 23 regional metamorphism, 55 See also metamorphism

reptile Cretaceous Period extinction, 10 Mesozoic Era. 10 rhodochrosite. 31 rhombic crystalline system, 31 river, sediment transportation, 48-49 rock, 60-75 color, 62 formation, 16-17, 62 identification, 62-63 mineralogical composition, 62 shape, 62 transformation: See metamorphism See also specific types, for example granite rock crystal, 22 rock cycle, 6-7, 57 Rocky Mountains (North America), formation, 10 Rodinia (early supercontinent), 8 rose guartz, 22 ruby, color, 32

safety measure, radioactive material, 90, 91 salt (halite), 19, 20 extraction, 27 ionic bond, 28 structure, 21, 28-29 salt deposit, hornito formation, 27 sandstone classification, 69 Petra, 74-75 Uluru, 58-59 sapphire, color, 33 Saudi Arabia, Black Stone of the Ka'bah, 59 scheelite, 31 schist, 55 types, 72-73 Scotland, gneiss formation, 9, 54-55 sediment soil formation, 56

sedimentary rock detrital rock. 68-69 formation, 46-49, 57 marine organic remains, 66-67 See also stalactite; stalagmite sedimentation, 15, 48 semimetal mineral. 20 semiprecious stone color, 33 See also precious stone Serapis (Egyptian god), 75 Siberia, Ural Mountains formation, 9 siderite. structure. 21 Sierra Nevada range (United States), 44-45 silicate, structures, 29, 36-37 silicon 79 sill (rock formation), 42, 65 Silurian Period. 9 silver crystal dendrite, 20 mining, 80-81 sinkhole, 50 slate, 39, 72 formation, 9 micrography, 72 phyllite formation, 54, 72 sluice box, 85 Smithsonian Institution, Hope Diamond, 35 smoky quartz, 22 soil formation, 56 humus, 57 profile, 57 types, 56 South Africa Cango Caves, 50-51 diamonds, 35 stalactite, 50 formation, 51 stalagmite, 50 stock (rock formation), 43 streak color, 23 See also color

water transportation, 48-49

wind transportation, 47

stripe (rock), 72 subsoil, 57 sulfate. 39 sulfide. 39 sulfur, 19, 20, 22 supercontinent, 8, 9

talc, 37 hardness, 24 Taylor, Elizabeth, 35 Taylor-Burton diamond, 35 temperature, degree of metamorphism, 55 terminal moraine. 47 Tertiary Period, 10-11 tetragonal crystalline system, 31 texture (rock), 63 thyroid, scintillography, 91 till, glaciers, 47 **topaz**, 31 color, 33 hardness, 25 Torres del Paine National Park (Chile), 16-17 tourmaline, 24-25 transportation, eroded materials, 15 Triassic Period, 10 triclinic crystalline system, 31 trigonal crystalline system, 31 trilobite, 9, 52 tropics, laterite soil, 56 tuff, detrital rocks, 68 tunnel, formation, 51 turquoise, color, 33

Uluru-Kata Tiuta National Park (Australia), 58-59 unconformity, rock layers, 53 United Kingdom Giant's Causeway, 65 royal family's diamond ownership, 34, 35 United States of America Bingham Canyon, 82-83 Corkscrew Canyon, 6-7, 14-15 gold mining, 84-85 Grand Canyon, 52-53, 66 Mauna Loa volcano, 12-13 Neversink Pit. 40-41 Yosemite National Park, 44-45 Ural Mountains (Eurasia), formation, 9 uranium, 77 handling, 90 medical uses, 91

Valley of Diamonds (legend), 35 vanadinite, 30 Veladero mine (Argentina), 80-81 Victoria, Queen, Great Koh-I-Noor diamond, 34 volcanic ash, 68 ash cone, 43 volcanic rock (extrusive rock), 65 formation, 12, 42, 43 rock cycle, 57 volcano

caldera, 43 Dallol, 18-19, 26-27 Mauna Loa 12-13 rock formation, 42, 65



water cave formation, 50-51 erosion, 14 hornitos, 26, 27 sediment transportation, 48-49 weathering, 15 waterfall formation, 48 Yosemite National Park, 45 weathering, 14, 15 wind deserts, 46 erosion, 14 sediment transportation, 47 Winston, Harry, 35

X-Z

X-ray diffraction, 22 crystal structure identification, 28 Yosemite National Park (United States), 44-45 Yucatán Peninsula (Mexico), meteor, 10 zooxanthellae, coral reefs, 67



#### ROCKS AND MINERALS

Britannica Illustrated Science Library



